NOTICE!!

These documents have been scanned!

Do not place un-scanned documents beneath this notice!

Do not remove this notice from this file!

GPO Jacket No. 560-102 Print Order 61540 Rise Business Services, LLC Job=AZ15 5/23/2019



Box Number = AZ15085



Claim Begin-End: AMC389633-AMC389633

1 Initial Receipt



United States Department of the Interior Bureau of Land Management

Receipt

BUSINESS & SUPPORT SVCS DIV ONE N CENTRAL AVE SUITE 800 PHOENIX, AZ 85004 -4427

No:

1651668

Phone: (602) 417-9200

Transaction #: 1705832 Date of Transaction: 02/12/2008 CUSTOMER: JIM PRESSLEY

ENTERED INTO COMPUTER MAR 26 2008 PB

8803 W SELDON LN PEORIA, AZ 85345

LINE #	QTY	DESCRIPTION	REMARKS	UNIT PRICE	TOTAL
1		LOCATABLE MINERALS / MINING CLAIMS- NEW,UNADJUD, ONE OR MORE AUTH NOS / NEW MINING CLAIM PROCESSING FEE \$15 (1930) CASES: AMC389633/\$15.00		- n/a -	15.00
2		LOCATABLE MINERALS / MINING CLAIMS- NEW,UNADJUD, ONE OR MORE AUTH NOS / NEW MINING CLAIM LOCATION FEE \$30 (1993) CASES: AMC389633/\$30.00		- n/a -	30.00
3	1.00	LOCATABLE MINERALS / MINING CLAIMS- NEW,UNADJUD, ONE OR MORE AUTH NOS / NEW MINING CLM MAINT FEE \$125 (1993 CASES: AMC389633/\$125.00		- n/a -	125.00
TOTAL: \$					

	PAYMENT INFORMATION									
NOTE: It	NOTE: Items will appear on credit card statement as "Bureau of Land Mgmt CO".									
1	AMOUNT:	\$170.00	POSTMARKED:	N/A						
	TYPE:	CREDIT CARD	RECEIVED:	02/12/2008						
		PRESSLEY, JIM								
	1	8803 W SELDON LN								
		PEORIA AZ 85345								
	CARD NO:	XXXXXXXXXXXX2426	AUTH CODE:	131399						
	NAME ON	GLENN R MELLOTT								
	CARD:	GEENIN R WIEDEOTT								
	EXPIRES:	07/31/2011								
	SIGNATURE:	GPA(III)								

NOTICE!!

These documents have been scanned!

Do not place un-scanned documents beneath this notice!

Do not remove this notice from this file!

GPO Jacket No. 560-102
Print Order 61540
Rise Business Services, LLC
Job=AZ15 5/23/2019



Box Number= AZ15085



Claim Begin-End: AMC389633-AMC389633

2 Correspondence



UNITED STATES DEPARTMENT OF INTERIOR **BUREAU OF LAND MANAGEMENT**

Amc 389633

Relinquishment of Arizona Mining Claim(s)

I(We) Print name Signature

Hereby relinquish and abandon all right, title, and interest in the following described mining claim(s):

10			-		
AMC Number	Legal description of claim location: (Township, Range, Section and quarter section)	Dates of Original locations	Volume and Page where recorded: County of Arizona (if available)		
389633	T9N R2E Sec 21	01/01/2008	B4584 P355 03/28/2008		
395867	T9N R2E Sec 16,17	01/19/2009	B4647 P971 02/09/2009		
399772	T9N R2E Sec 21	02/28/2010	B4730 P3 03/19/2010		
399773	T9N R2E Sec 21	02/28/2010	B4730 P4 03/19/2010		
413461	T10N R5W Sec 25	01/08/2012	B4860 P952 02/09/2012		
413462	T10N R5W Sec 25	01/08/2012	B4860 P952 02/09/2012		

County of: , in the year 20/9. Day of _, a notary public, personally appeared , known to me (or proved to me on the oath of to be the person whose name is subscribed to the within instrument, and acknowledged that he (she or they) executed the same.

> CAROL A. PITTARD Notary Public - Arizona Yavapai County Commission # 556252

My Comm. Expires Nov 11, 2022

NOTON THIS CLASM

Notary Public in and for the State of

12320MA

County of _____

My commission expires: 11/11/2022

Selvanan, He 86537 P.O. Box 1603. Mellott

PHOENIX AZ 852 27 J.M 2019 PM 5 L

BLM AZ STATE OFFICE

2019 JUN 28 P 2: 34

One north central Are Swife 810 Phoenix, Az 85004-4427

B5004-442700

Hellettellettelletterettelletellettellettellettetelettellette

UNITED STATES DEPARTMENT OF INTERIOR BUREAU OF LAND MANAGEMENT

Relinquishment of Arizona Mining Claim(s)

AMC 389633 395867 399772 413461

I(We) Print name _	Ulm Pre	ssley	
Signature	11 6	muy	
Hereby relinquish a	nd abandon all right, title, and	d interest in the following	g described mining claim(s):
AMC Number	Legal description of claim location: (Township, Range, Section and quarter section)	Dates of Original locations	Volume and Page where recorded: County of Arizona (if available)
389633	T9N R2E Sec 21	01/01/2008	B4584 P355 03/28/2008
395867	T9N R2E Sec 16,17	01/19/2009	B4647 P971 02/09/2009
399772	T9N R2E Sec 21	02/28/2010	B4730 P3 03/19/2010
399773	T9N R2E Sec 21	02/28/2010	B4730 P4 03/19/2010
449368	T9N R2E Sec 21	02/03/2018	2018-0010621 NML03/02/2018
413462	T10N R5W Sec 25	01/08/2012	B4860 P952 02/09/2012
Date: 8 27	2019		
•	ona_		
	ricopa		
	Day of Augus		e year <u>30/9</u> .
			ary public, personally appeared
			r proved to me on the oath of
			cribed to the within instrument,
and acknowledged	that he (she or they) executed	i the same.	709 PHG
Nota	ANTELLE RUBIO Iny Public - State of Arizone MARICOPA COUNTY by Commission Expires September 17, 2021	tary Public in and for the	DENIX 2

My commission expires: 9/17/2001

UNITED STATES DEPARTMENT OF INTERIOR BUREAU OF LAND MANAGEMENT

AMC 389633 395867 399772

> B 449368 F 413461

Relinquishment of Arizona Mining Claim(s)

I(We) Print name ROBERT WAYNE AlliSon

AZ STATE OFF

Signature

Rot Waye Olle

Hereby relinquish and abandon all right, title, and interest in the following described mining claim(s):

Legal description of claim location: (Township, Range, Section and quarter section)	Dates of Original locations	Volume and Page where recorded: County of Arizona (if available)	
T9N R2E Sec 21	01/01/2008	B4584 P355 03/28/2008	
T9N R2E Sec 16,17	01/19/2009	B4647 P971 02/09/2009	
T9N R2E Sec 21	02/28/2010	B4730 P3 03/19/2010	
T9N R2E Sec 21	02/28/2010	B4730 P4 03/19/2010	
T9N R2E Sec 21	02/03/2018	2018-0010621 NML03/02/2018	
T10N R5W Sec 25	01/08/2012	B4860 P952 02/09/2012	
	claim location: (Township, Range, Section and quarter section) T9N R2E Sec 21 T9N R2E Sec 16,17 T9N R2E Sec 21 T9N R2E Sec 21 T9N R2E Sec 21 T9N R2E Sec 21	claim location: Dates of Original locations (Township, Range, Section and quarter section) 1000 at locations T9N R2E Sec 21 01/01/2008 T9N R2E Sec 16,17 01/19/2009 T9N R2E Sec 21 02/28/2010 T9N R2E Sec 21 02/28/2010 T9N R2E Sec 21 02/03/2018	

Date: 6/13/19
State of: Arizona
County of: Mari Copa
On this 13th Day of June, in the year 2019.
Before me, Tulie, Ann Mills, a notary public, personally appeared Robert Wayne Allison, known to me (or proved to me on the oath of
Robert Wayne Allison, known to me (or proved to me on the oath of
to be the person whose name is subscribed to the within instrument,
and acknowledged that he (she or they) executed the same.




Notary Public in and for the State of

Arizona

County of Maricopa

My commission expires:

7/15/2022



ROBERT AlliSON 15/29 W. Ray Rogers Rd. SURPRISE AZ 85387



2552 8467



1000

\$6.85

RETURN RECEIPT REQUESTED

RETURN RECEIPT REQUESTED

IN, CENTRAL AVE. SUITE 800 PhoEMIX, AZ 85004

MEERES-OFFINO DEST, hopping the properties of th

PHOENIX. ARIZONA

BLM AZ STATE OFFICE 2019 JUN 17 P 3- 22

NOTICE!!

These documents have been scanned!

Do not place un-scanned documents beneath this notice!

Do not remove this notice from this file!

GPO Jacket No. 560-102 Print Order 61540 Rise Business Services, LLC Job=AZ15 5/23/2019



Box Number= AZ15085



Claim Begin-End: AMC389633-AMC389633

3 Transfers



NO DOCUMENTS FOUND

NO DOCUMENTS FOUND NO DOCUMENTS FOUND

NOTICE!!

These documents have been scanned!

Do not place un-scanned documents beneath this notice!

Do not remove this notice from this file!

GPO Jacket No. 560-102 Print Order 61540 Rise Business Services, LLC Job=AZ15 5/23/2019



Box Number= AZ15085



Claim Begin-End: AMC389633-AMC389633

4 Annual Filings





United States Department of the Interior

BUREAU OF LAND MANAGEMENT
Arizona State Office
One North Central Avenue, Suite 800
Phoenix, Arizona 85004-4427
www.blm.gov/az/
OCT 2 3 2018



In Reply Refer To: 3800 (9200) BS

AMC389633, AMC399772, AMC413461, AMC395867

CERTIFIED MAIL - RETURN RECEIPT REQUESTED No. 9214 8901 9403 8374 2592 59

NOTICE

DENNIS BRODERICK 13139 N 21ST AVE PHOENIX, AZ 85029 This Notice Affects Those Claims

Shown in the Block Below.

AMC389633, AMC399772, AMC399773, AMC413461, AMC413462, AMC395867 BC GOLD #3, BC GOLD #5, BC GOLD #6, CW'S PLACE, INDIAN CREEK, BC GOLD #4

Maintenance Fee Waiver Held for Rejection

This office received the Maintenance Fee Waiver Certification (waiver) for the above listed mining claim(s). The waiver is not properly completed and does not meet the annual filing requirements.

In accordance with 43 Code of Federal Regulations (CFR) 3835.10, the name, address, and original signatures of all owners of the mining claim must be included on the waiver form. Please correct the discrepancy as noted below:

Not all owners of the mining claims have signed the document. Please obtain the missing signatures on the enclosed copy of the waiver.

In order to correct the defect in the waiver, per 43 CFR 3835.93, you must provide this office with the requested information within 60 days of your receipt of this notice. If you are unable to provide this information, you have the option of paying the annual maintenance fee of \$155 per claim (\$155 per 20 acres for placer claims larger than 20 acres). If we do not receive the requested corrections or the maintenance fees within the 60 day time frame, the claim(s) will be declared forfeited and closed.

Signatures received BS

If additional information is required, please contact Brent Squires at 602-417-9397. Please include your AMC serial number(s) on all correspondence.

Sincerely,

Lucas Lucero

Deputy State Director

Lands, Minerals and Energy Division

USPS Tracking^{® FAQ:}

(https://www.usps.com/faqs/uspstracking-faqs.htm)

Track Another Package +

Tracking Number: 9214890194038374259259

Remove

Your item has been delivered to the original sender at 1:47 pm on November 26, 2018 in PHOENIX, AZ 85004.

Delivered

November 26, 2018 at 1:47 pm Delivered, To Original Sender PHOENIX, AZ 85004 Feedbac

Return Receipt Electronic

Tracking History

November 26, 2018, 1:47 pm

Delivered, To Original Sender

PHOENIX, AZ 85004

Your item has been delivered to the original sender at 1:47 pm on November 26, 2018 in PHOENIX, AZ 85004.

November 24, 2018, 7:37 am

Delivery Attempted - No Access to Delivery Location PHOENIX, AZ 85004

November 23, 2018, 9:24 am Arrived at Unit PHOENIX, AZ 85034

November 23, 2018, 1:06 am

Departed USPS Regional Facility
PHOENIX AZ DISTRIBUTION CENTER

November 22, 2018

In Transit to Next Facility

November 19, 2018, 12:05 pm

Unclaimed/Being Returned to Sender PHOENIX, AZ 85029

Reminder to Schedule Redelivery of your item

November 2, 2018, 12:08 pm Notice Left (No Authorized Recipient Available) PHOENIX, AZ 85029

November 2, 2018, 5:31 am Arrived at Unit PHOENIX, AZ 85029

October 31, 2018, 7:39 pm Arrived at USPS Regional Facility

PHOENIX AZ DISTRIBUTION CENTER

October 31, 2018, 6:24 pm Accepted at USPS Origin Facility PHOENIX, AZ 85004

October 24, 2018

Pre-Shipment Info Sent to USPS, USPS Awaiting Item

Product Information

See Less

Can't find what you're looking for?

Go to our FAQs section to find answers to your tracking questions.

FAQs (https://www.usps.com/faqs/uspstracking-faqs.htm)

Feedback

The easiest tracking number is the one you don't have to know.

With Informed Delivery®, you never have to type in another tracking number. Sign up to:

- See images* of incoming mail.
- Automatically track the packages you're expecting.

- Set up email and text alerts so you don't need to enter tracking numbers.
- Enter USPS Delivery Instructions™ for your mail carrier.

Sign Up

(https://reg.usps.com/entreg/RegistrationAction_input?

*NOTE: Black and white (grayscale) images show the outside, front of letter-sized envelopes and mailpieces that have been provided by the state of the size of the

Feedback



United States Department of the Interior

BUREAU OF LAND MANAGEMENT Arizona State Office One North Central Avenue, Suite 800 Phoenix, Arizona 85004-4427 www.blm.gov/az/

OCT 29 2018



In Reply Refer To: 3800 (9200) BS AMC389633, AMC399772, AMC413461, AMC395867

CERTIFIED MAIL - RETURN RECEIPT REQUESTED No. 9214 8901 9403 8374 2593 27

NOTICE

ROBERT & DAWN ALLISON 15129 W ROY ROGERS RD SURPRISE, AZ 85387 This Notice Affects Those Claims

Shown in the Block Below.

AMC389633, AMC399772, AMC399773, AMC413461, AMC413462, AMC395867 BC GOLD #3, BC GOLD #5, BC GOLD #6, CW'S PLACE, INDIAN CREEK, BC GOLD #4

Maintenance Fee Waiver Held for Rejection

This office received the Maintenance Fee Waiver Certification (waiver) for the above listed mining claim(s). The waiver is not properly completed and does not meet the annual filing requirements.

In accordance with 43 Code of Federal Regulations (CFR) 3835.10, the name, address, and original signatures of all owners of the mining claim must be included on the waiver form. Please correct the discrepancy as noted below:

Not all owners of the mining claims have signed the document. Please obtain the missing signatures on the enclosed copy of the waiver.

In order to correct the defect in the waiver, per 43 CFR 3835.93, you must provide this office with the requested information within 60 days of your receipt of this notice. If you are unable to provide this information, you have the option of paying the annual maintenance fee of \$155 per claim (\$155 per 20 acres for placer claims larger than 20 acres). If we do not receive the requested corrections or the maintenance fees within the 60 day time frame, the claim(s) will be declared forfeited and closed.

Signatures accived BS

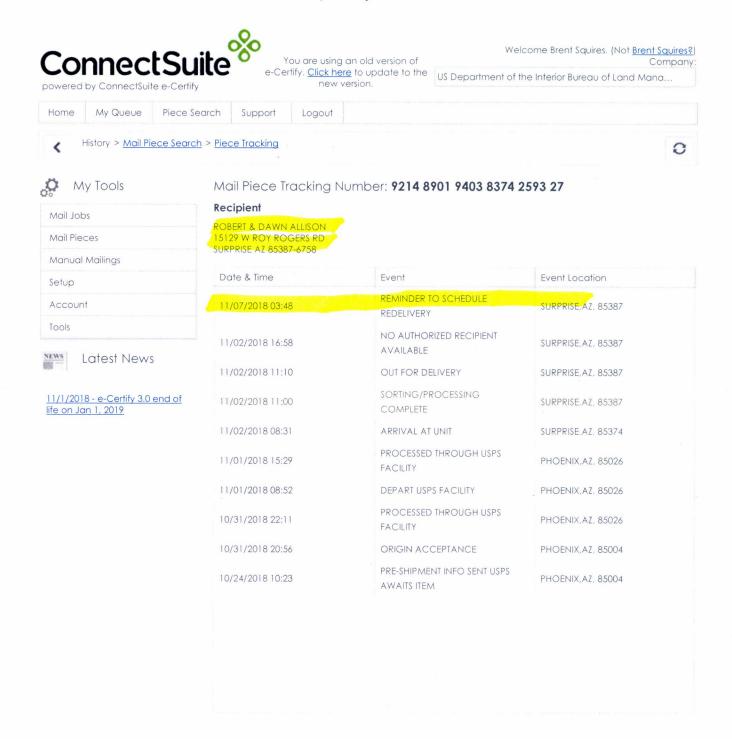
If additional information is required, please contact Brent Squires at 602-417-9397. Please include your AMC serial number(s) on all correspondence.

Sincerely,

Lucas Lucero

Deputy State Director

Lands, Minerals and Energy Division



© 2017 Connect-Suite.com. Release: v4.21 [WIN-9K2OP4JOF6N]



United States Department of the Interior

BUREAU OF LAND MANAGEMENT

Arizona State Office
One North Central Avenue, Suite 800
Phoenix, Arizona 85004-4427
www.blm.gov/az/
OCT 2 9 2018



In Reply Refer To: 3800 (9200) BS AMC389633, AMC399772, AMC413461, AMC395867

CERTIFIED MAIL - RETURN RECEIPT REQUESTED No. 9214 8901 9403 8374 2593 34

NOTICE

GLENN MELLOTT PO BOX 1603 SELIGMAN, AZ 86337 This Notice Affects Those Claims

Shown in the Block Below.

SELIGMAN, AZ 8033/

AMC389633, AMC399772, AMC399773, AMC413461, AMC413462, AMC395867 BC GOLD #3, BC GOLD #5, BC GOLD #6, CW'S PLACE, INDIAN CREEK, BC GOLD #4

Maintenance Fee Waiver Held for Rejection

This office received the Maintenance Fee Waiver Certification (waiver) for the above listed mining claim(s). The waiver is not properly completed and does not meet the annual filing requirements.

In accordance with 43 Code of Federal Regulations (CFR) 3835.10, the name, address, and original signatures of all owners of the mining claim must be included on the waiver form. Please correct the discrepancy as noted below:

Not all owners of the mining claims have signed the document. Please obtain the missing signatures on the enclosed copy of the waiver

In order to correct the defect in the waiver, per 43 CFR 3835.93, you must provide this office with the requested information within 60 days of your receipt of this notice. If you are unable to provide this information, you have the option of paying the annual maintenance fee of \$155 per claim (\$155 per 20 acres for placer claims larger than 20 acres). If we do not receive the requested corrections or the maintenance fees within the 60 day time frame, the claim(s) will be declared forfeited and closed.

Signatures received BS

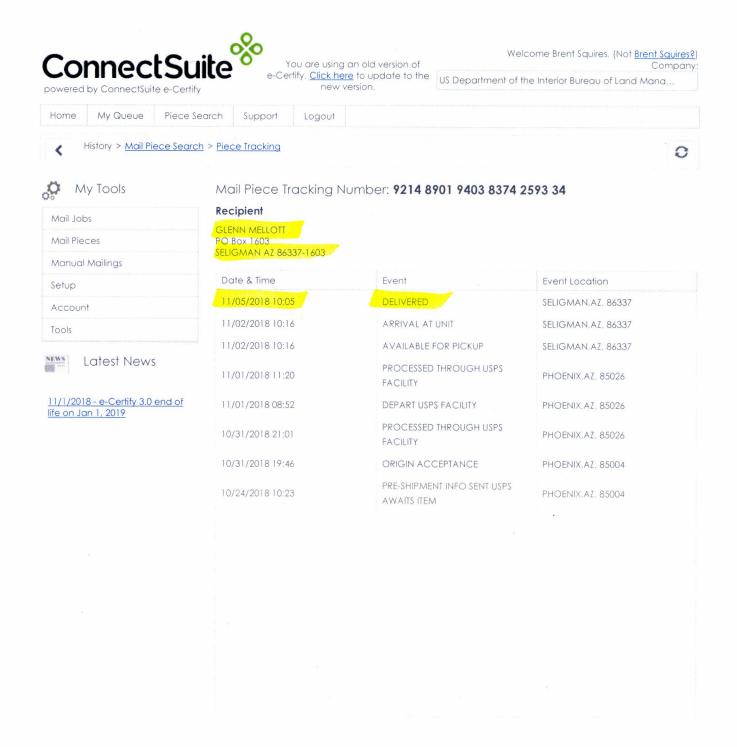
If additional information is required, please contact Brent Squires at 602-417-9397. Please include your AMC serial number(s) on all correspondence.

Sincerely,

Lucas Lucero

Deputy State Director

Lands, Minerals and Energy Division



© 2017 Connect-Suite.com. Release: v4.21 [WIN-PROOF-LOF-N]

NOTICE OF INTENTION TO HOLD MINING CLAIMS/SITES When Recorded Return Document to: JimPressley 8803 W. SELDON LN. PEORIA, AZ 85345	BLM Date Stamp		PHOENIX, ARIZONA	2018 NOV 27 A II:	RECEIVED M AZ STATE OFFICE
Check here if this is a change of address. Telephone: 602-882-8473	5		N	32	-ICE
E-mail Address: japdep@aol.com					
I (We) intend to hold the claims(s) and/or site(s) listed below for the cal file a Notice of Intent to Hold in the county where the claim (s) is locate Reason for filing a Notice of Intent to Hold instead of an assessment will Maintenance fee was paid to maintain claim(s) during this assessment will or tunnel sites. ☐ Claim(s) was located during the current assessment year. ☐ BLM has deferred assessment work (attach copy of decision grand deferment including date petition was filed.)	d. ork filing (che ment year.	eck one):			d or will

Line No.	AMC NUMBER	CLAIM/SITE NAME	COUNTY RECORDER DATA (If available)	TWP	RNG	SEC
1	449368	MISSING LINK	2018-0010621 NML03/02/2018	9N	2E	21
2		*				
3						
4						
5						
6						
7						
8		PI				
9	0					
10						

RAM

NOV 3 0 2018 # 43/7366

Form: MCF110 Revised July 2014 Page 1 of 2

NOTICE	OF	INTENTION 7	TO	HOLD	MINING	CLAIMS/SI	TES
page 2							

l. State	of Arizona,	County of	YAVAPAI
----------	-------------	-----------	---------

- 2. I (Name) Jim Pressley
- 3. Reside at (Address) 8803 W. SELDON LN.

City PEORIA County MARICOPA State AZ Zip 85345 being duly sworn, depose and say that I am a citizen of the United States, more than eighteen years of age, that all of the facts set forth in this notice, subject to the provisions and penalties of 18 U.S.C. 1001 pertaining to the filing of false, fictitious, or fraudulent statements with the United States, are true and correct according to the best of my knowledge, information and belief.

4. Owner's name and address (If not shown in Items 1-3 above).

Bureau of Land Management Arizona State Office www.blm.gov/az No. of Claims: _____ x \$10 = ____ Check No: ____ Init. ____ Receipt No.: ____ For BLM Use Only

> Form: MCF110 Revised July 2014 Page 2 of 2

Jim Pres	ssley							
8803 W.	Seldon Ln.							
Peoria, A	Z 85345							
		s a change of address.						
	e: 602-882-84							
E-mail add	dress: japde	ep@aol.com						
AFFIDAV	IT OF PERFO	RMANCE OF ANNUAL WO	DRK			71		
						PHC	2018	Z
1. State of	f Arizona, Cou	nty ofYavapai	SS:	BLM		EN CONTRACTOR	NO	A R
		Proceley		Date Stamp		HOENIX, ARIZONA	NOV 27	STATI
3. Reside at (Address)8803 W. Seldon Ln.				Stamp		ARI	D	1,1
0. 1105140	at (/ taa/000) _					70	=	977
o: Do	orio	Mor	ioono			D	W	FFICE
City Per	Olia	CountyMar	сора					
correct ac 4. Owner'	s name and a	to the filing of false, fictitious best of my knowledge, infordedress (If not shown in Item acquainted with the mining of said staims).	rmation and belief. s 1-3 above) claim(s). The work and	d improver	ments wer	e made	by an	d at the
expense	or the owner(s) of said claim(s). Said conti		, listed on	this docu	ment, ar	e situ	ated in t
****		(optional) Mining District;	Yavapai		County	, Arizon	a.	×
Line No.	AMC NUMBER	CLAIM/SITE NAME	COUNTY RECORD DATA (If available)	ER	TWP	RN	G	SEC
1	413461	CWS Place	B4860 P952 02/09/2012		10N	5W		25
2		5						
3				9	Secretary Construction Control of			
4			,					
5								
6								CCT CCTCCCCCCCCCCCCCCCCCCCCCCCCCCCCCCC
		1						

When Recorded Return Document to:

Form: MCF108 Revised July 2014 Page 1 of 2

				BLM Date Stamp		PHOENIX, ARIZON,	2018 NOV 27 A II:	RECEIVED BLM AZ STATE OFFI
							$\frac{\omega}{\omega}$	- ()
7								
8						-		
9						2		
10							-	
a conti 7. Tha Glenn	guous group o t the following Mellott, Rober	of claims for the benefit of all, repersons were employed to pert Allison, Dennis Broderick, D	not including the form the work aroug Teutch, Bill to	ocation work nd improvem Southern, Mil	ents descrit ke Tomlin.	ped herein:	Jim P	ressley
9. Date	ed: <u>///</u> 27/1 d	Signature: /n	Muc	ly		,		
SUBS	CRIBED AND	SWORN TO before me, a No	tary Public, this _	627	day of	veinber:	20 15	2
Ву:	SOME	es tressi	24			Notary Public - (MARICOPA	State of Ariz	iona Y
Notary	Public		Aller		1011	My Commiss	sion Expir	es
Му Со	BLM Date Stamp ARECEIVED A II: 3 BLM Date Stamp ARECEIVED A II: 3 BLM Date Stamp ARECEIVED A II: 3 BLM Date Stamp ARECEIVED A III: 3 BLM Date Stamp ARECEIVED A III: 3 BLM Date Stamp A III: 3 A III STATE OFFICE A III: 3 BLM Date Stamp A III: 3 A III: 3 BLM Date Stamp A III: 3 A III: 3 BLM Date Stamp A III: 3 A III: 3 BLM Date Stamp A III: 3 A III: 3 BLM Date Stamp A III: 3 A III: 3 BLM Date Stamp A III: 3 A III: 3 BLM Date Stamp A III: 3 A III: 3 BLM Date Stamp A III: 3 A III: 3 BLM Date Stamp A III: 3 A III: 4 A III: 3 A III: 4 A II							
			No. of Cl	aims:	x\$	10 =		
			1					1
		•	1					
			For RI M	Uso Only				1

Form: MCF108 Revised July 2014 Page 2 of 2 D

When Red		Document to:				*	
-	Seldon Ln.						
Peoria, AZ							
		s a change of address.					
	602-882-84						
E-mail add	dress: japde	ep@aol.com					
AFFIDAV	IT OF PERFO	RMANCE OF ANNUAL W	ORK				
				78		무(26 K
1. State of	Arizona, Cou	nty of <u>Yavapai</u>	SS:	BLM)EN	NOV AZ
2. I (Name	e)James P	ressley		Date Stamp		><	2 Sign
3. Reside	at (Address) _	8803 W. Seldon Ln.				AR	===
						170	<u>-</u> 90
City Per	oria	County Mai	ricopa			NA	FICE
eighteen y U.S.C. 10 correct ac	rears of age, a 01 pertaining cording to the	being duly sworn, de and that all of the facts set for the filing of false, fictitious best of my knowledge, infoddress (If not shown in Item	orth in this affidavit, sul s, or fraudulent statemormation and belief.	bject to the ents with th	provision e United	s and pen States, are	alties of 18 e true and
5. That I a	am personally of the owner(s	acquainted with the mining) of said claim(s). Said cont _ (optional) Mining District;	iguous group of claims	, listed on t	ents were his docun _ County,	nent, are s	and at the situated in the
Line No.	AMC NUMBER	CLAIM/SITE NAME	COUNTY RECORD DATA (If available)	ER	TWP	RNG	SEC
1	395867	BC Gold #4	B4647 P971 02/09/2009		9N	2E	16,17
2	399772	BC Gold #5	B4730 P3 03/19/2010		9N	2E	21
3							
4							
5		2					
6							
	1	1	L			1	

Form: MCF108 Revised July 2014 Page 1 of 2

AFFIDAVIT OF PERFORMANCE OF ANNUAL WORK - page 2

	BLM Date Stamp		PHOENIX, ARIZONA	2018 NOV 27 A 11: 33	RECEIVED RIM AZ STATE OFFICE
7.	* .			10	
8					
9		·			
10					
a contiguous group of claims for the benefit of all, not in 7. That the following persons were employed to perform Glenn Mellott, Robert Allison, Dennis Broderick, Mike 7. That the work and improvements performed were:	n the work and improvem Tomlin, Steve Stromberg	ents descrit			
9. Dated: /// 27// 8 Signature:	July				×
SUBSCRIBED AND SWORN TO before me, a Notary	Public, this 27	day of N_0	od mgv	20 <u> </u>	8
By: 1000 Public 10			DAWPI WC Notay Public - 81 MARICOPA My Commission October 18	ate of Arizo COUNTY	a /
Bureau of Land Management Arizona State Office www.blm.gov/az	No. of Claims: Check No.: Receipt No.: For BLM Use Only	Init			

Form: MCF108 Revised July 2014 Page 2 of 2

	lecorded Return ressley	Document to:						
	W. Seldon Ln.							
Peoria	, AZ 85345	nn dann ann an an gaine, ann gaine an deil deireach dòrnach air ag bòrgaigh ta roigh bro phòr abh da Baig						
		s a change of address.						
Telepho	one: 602-882-84	173						
E-mail a	address: japde	ep@aol.com						
					oglice roto ales constitues		-	<u>. a</u>
AFFIDA	VIT OF PERFO	RMANCE OF ANNUAL WO	PRK			HO	70	3
						<u> </u>	NOV	AZ
		nty of <u>Yavapai</u>	ss:	BLM Date		ENIX, ARIZONA	V 27	ECE
2. I-(Name) James Pressley Stamp						AR	_	TE IVE
3. Reside at (Address) 8803 W. Seldon Ln.						170	A H	유미
						N N	w	FIC
CityF	Peoria	CountyMari	icopa				w	m
eightee U.S.C. correct	n years of age, a 1001 pertaining according to the	being duly sworn, dep and that all of the facts set fo to the filing of false, fictitious best of my knowledge, infor ddress (If not shown in Items	orth in this affidavit, sub s, or fraudulent stateme rmation and belief.	oject to the ents with th	provision ne United	s and per States, a	nalties re true	of 18 and
		acquainted with the mining o						
expens	se of the owner(s) of said claim(s). Said conti	guous group of claims	, listed on	this docun	nent, are	situate	ed in the
		(optional) Mining District;	Yavapai		_ County,	Arizona.		
Lir		CLAIM/SITE NAME	COUNTY RECORD DATA (If available)	ER	TWP	RNG	S	EC
1	389633	BC Gold #3	B4584 P355 03/28/2008		9N	2E	2	21
2	399773	BC Gold #6	B4730 P4 03/19/2010		9N	2E	,	21
3								
4								
5								
	1							

Form: MCF108 Revised July 2014 Page 1 of 2

		and the second s						
*				BLM Date Stamp		PHOENIX, ARIZONA	2018 NOV 27 A II: 3	RECEIVED
					T		- ω	
7								
8				8				
9								
10								
7. That	the following Mellott, Rober	f claims for the benefit of all, repersons were employed to pert Allison, Dennis Broderick, Marine improvements performed were	rform the work ar	nd improvem e Stromberg	ents describ			
		8						
9. Date	ed: ///27/18	Signature:	hu	7			THE PERSON NAMED OF THE PE	
SUBSO By: Notary	CRIBED AND	SWORN TO before me, a No	tary Public, this_	27		Vem Mo DAVIN MO stay Public - Sta MARIGOPA C My Commissio October 19	ite of Arizo COUNTY in Expire	Ca
			No. of Cl	aims:	x \$	10 = '		
	of Land Mar		1).:				
	a State Office lm.gov/az			lo.:				
			For BLM I					
								1

Form: MCF108 Revised July 2014 Page 2 of 2

When Rec	orded Return	Document to:						
	Seldon Ln.							
Peoria, AZ	85345	and a firm of the state of the						

☐ Check	k here is this is	s a change of address.						
Telephone	602-882-84	173						
E-mail add	lress: japde	ep@aol.com						
AFFIDAVI	T OF PERFO	RMANCE OF ANNUAL WO	ORK			PH	2018	Z .
1. State of	Arizona, Cou	nty of <u>Yavapai</u>		BLM		PHOENIX, ARIZON	NOV	A RE
2. I (Name) James P	ressley		Date Stamp		×.	27	STAT
3. Reside			ARIZ	\triangleright	ma			
						W. 0		OFFICE
City Ped	oria	CountyMar	icopa			<i>D</i>	w	Œ
eighteen y U.S.C. 10 correct ac	rears of age, a 01 pertaining to cording to the	being duly sworn, de and that all of the facts set fo to the filing of false, fictitious best of my knowledge, info ddress (If not shown in Item	orth in this affidavit, sub s, or fraudulent stateme rmation and belief.	oject to the ents with t	e provision he United	s and pe States, a	nalties re trus	of 18 and
5. That I a	m personally	acquainted with the mining	claim(s). The work and	Limprover	ments were	e made b	v and	at the
		of said claim(s). Said conti						
Million and the Addition of the Management of the Addition of		_ (optional) Mining District;	Yavapai		County,	Arizona.		
Line No.	AMC NUMBER	CLAIM/SITE NAME	COUNTY RECORD DATA (If available)	ER	TWP	RNG		SEC
1	413462	Indian Creek	B4860 P952 02/09/2012		10N	5W		25
2			27					
3		3						
4								
5								The second second
6								

Form: MCF108 Revised July 2014 Page 1 of 2

AFFIDAVIT OF PERFORMANCE OF ANNUAL WORK - page 2

		BLM Date Stamp		PHOENIX, ARIZONA	2018 NOV 27 A II: 3	RECEIVED
7			N N		w	Ш
8						
9						
10						
a contiguous group of claims for the benefit of all, not in 7. That the following persons were employed to perform Glenn Mellott, Robert Allison, Dennis Broderick, Do 8. That the work and improvements performed were: _	m the work aroug Teutch, N	nd improvem like Tomlin.	ents describ			SSM diagnosium silvid diritancia paparana
	Ż	/,				
9. Dated: /// <i>}1</i> // 8 Signature:	Vau	My	1		before the contract of the con	
By: DWRS CRIBED AND SWORN TO before me, a Notary Notary Public My Commission Expires	Public, this _	27	day of A	MARIGO My Comm	ED COLLAI	r.zona TY
Bureau of Land Management Arizona State Office	1	aims:				
www.blm.gov/az	1	No.:				
	For BLM	Use Only				1

Form: MCF108 Revised July 2014 Page 2 of 2

United States Department of the Interior Bureau of Land Management

Receipt

DIV OF LANDS, MINRLS & ENERGY ONE N CENTRAL AVE PHOENIX, AZ 85004 -4427 Phone: 602-417-9200

No:

4317366

Transaction #: 4433837

Date of Transaction: 11/27/2018

CUSTOMER:

JIM PRESSLEY

8803 W SELDON LN

PEORIA,AZ 85345-2518 US

LINE #	QTY	DESCRIPTION	REMARKS	UNIT PRICE	TOTAL		
1	1.00	AUTH NO. ONLY / MINING CLAIM	NOI 2018/1 POL 2018/7 WAIVERS ALREADY ON FILE	- n/a -	105.00		
	TOTA						

	PAYMENT INFORMATION										
NOTE: It	NOTE: Items will appear on credit card statement as "Bureau of Land Mgmt CO".										
1	AMOUNT:	POSTMARKED:	N/A								
6	TYPE:	CREDIT CARD	RECEIVED:	11/27/2018							
-		PRESSLEY, JIM 8803 W SELDON LN PEORIA AZ 85345-2518 US									
	CARD NO:	XXXXXXXXXXX5005	AUTH CODE:	186140							
2 ×	NAME ON CARD:	JIM PRESSLEY		5							
	SIGNATURE:										

REMARKS							
	,	,					

This receipt was generated by the automated BLM Collections and Billing System and is a paper representation of a portion of the official electronic record contained therein.



Form 3830-2 (January 2017)

United STATES DEPARTMENT OF THE INTERIOR BUREAU OF LAND MANAGEMENT





OMB NO. 1004-0114

Expires: January 31, 2020 449368

BLM RECORDATION SERIAL NUMBER

MAINTENANCE FEE WAIVER CERTIFICATION

SEE INSTRUCTIONS ON PAGE 2

- This small miner waiver is filed for the assessment year beginning on September 1, 2018 and ending on September 1, 2019 39586
- 2. The undersigned and all related parties owned ten or fewer mining claims, mill, or tunnel sites located and maintained on Federal lands in the United States of America on September 1, 2018
- The undersigned have performed the assessment work required by law for each mining claim listed prior to filing this waiver and understand that by filing this form, the undersigned must file an affidavit of assessment work with the Bureau of Land Management (BLM) by the December 30th following the filing of this waiver.
- The undersigned understand that if the assessment work obligation has not yet come due under 30 U.S.C. 28 (for those claims in their first assessment year only), a notice of intent to hold reciting this condition must be recorded by the December 30th following the filing of this waiver.
- The undersigned understand that mill and tunnel sites may also be listed on this waiver and be waived from payment of the maintenance fee, and that a notice of intent to hold for these sites is required to be filed with the BLM by the December 30th following the filing of this waiver.
- The undersigned understand and acknowledge that pursuant to 43 U.S.C. 1212 and 18 U.S.C. 1001, the filing or recording of a false, fictitious, or fraudulent document with the BLM may result in a fine of up to \$250,000, a prison term not to exceed five years, or both.
- 7. The mining claims, mill or tunnel sites for which this waiver from payment of the maintenance fees is requested are:

CLAIM OR SITE NAME

1. BC GOLD #3			AMC 389633	(913	
2. BC GOLD #5			AMC 399772		ì
3. BC GOLD #6		e e	AMC 399773		
4. CW'S PLACE		e .	AMC 413461		
5. INDIAN CREEK			AMC 413462		
6. MISSING LINK			AMC 449368		
7. BC GOLD #4	d		AMC 3958	367	
8.					
9.	4				8
10.					£.
The owner(s) (claimants) of the abov	e mining claims and sites are:				
			1/	\bigcap_{i}	
JIM PRESSLEY	* .		120	Mar	
	Name - Please Print)		(Owner's	Signature)	
8803 W. SELDON LN.		PEORIA		AZ	85345
(Owner's	s Mailing Address)	(City)	(State)	(Zip Code)
ROBERT ALLISON		F	Set Miss	7	
	Name - Please Print)	3	(Owner's S		
15129 W ROY ROGERS RO)AD	SURPIRSE		T A	85387
(Owner's	s Mailing Address)	(City)	PHOENI	Z(Zip Code)
				× ~	STA
(Owner's ?	Name - Please Print)		(Owner's S	Signature)	THE
	ANG	PHOENIX, ARIZ		AZIZ	83 6 7 9
(Owner's	s Mailing Address)	A STATE OF THE STA	City)	AZ (State)	(Code)
	10:0	A 85 aua 8001			FA
(Owner's)	Name - Please Print) 3013.	O STATE OF	(Owner's S	Signature)	
	PINI LISE	RECEIVED	-	AZ	86337
	Mailing Address)	(City)	(State)	(Zip Code)
(Continued on page 2)					

Form 3830-2 (January 2017)

UNITED STATES DEPARTMENT OF THE INTERIOR BUREAU OF LAND MANAGEMENT



FORM APPROVED

OMB NO. 1004-0114 Expires: January 31, 2020

MAINTENANCE FEE WAIVER CERTIFICATION

SEE INSTRUCTIONS ON PAGE 2

1. This small miner waiver is filed for the assessment year beginning on September 1, 2018 and ending on September 1, 2019 . 3 9 5 8 6 7 2. The undersigned and all related parties owned ten or fewer mining claims, mill, or tunnel sites located and maintained on Federal lands in the United States

of America on September 1, 2018 .

3. The undersigned have performed the assessment work required by law for each mining claim listed prior to filing this waiver and understand that by filing this form, the undersigned must file an affidavit of assessment work with the Bureau of Land Management (BLM) by the December 30th following the filing of this waiver.

4. The undersigned understand that if the assessment work obligation has not yet come due under 30 U.S.C. 28 (for those claims in their first assessment year only), a notice of intent to hold reciting this condition must be recorded by the December 30th following the filing of this waiver.

5. The undersigned understand that mill and tunnel sites may also be listed on this waiver and be waived from payment of the maintenance fee, and that a notice of intent to hold for these sites is required to be filed with the BLM by the December 30th following the filing of this waiver.

6. The undersigned understand and acknowledge that pursuant to 43 U.S.C. 1212 and 18 U.S.C. 1001, the filing or recording of a false, fictitious, or fraudulent document with the BLM may result in a fine of up to \$250,000, a prison term not to exceed five years, or both.

7. The mining claims, mill or tunnel sites for which this waiver from payment of the maintenance fees is requested are:

(CLAIM OR SITE NAME			BLM RECORDATION SERIAL NUMBER				
1. BC GOLD #3			AMC 389633					
2. BC GOLD #5			AMC 399772					
3. BC GOLD #6			AMC 399773					
4. CW'S PLACE			AMC 413461					
5. INDIAN CREEK			AMC 413462		***************************************			
6. BC. GOLD #4			AMC 395867					
7.					ಾ			
8.			7	2018	3			
9.			OE OE	NOV	AZ			
10.			PHOENIX	- N	STECE			
The owner(s) (claimants) of the above	mining claims and sites are:		ARICO		THE			
JIM PRESSLEY				70	OFFI			
(Owner's Na	ame - Please Print)		(Owner's Signal	tife) 28	-			
8803 W. SELDON LN.		PEORIA		AZ	85345			
(Owner's I	Mailing Address)	(City)	(State)	(Zip Code)			
ROBERT ALLISON								
(Owner's Na	ame - Please Print)		(Owner's Signat	ure)				
15129 W ROY ROGERS ROA	AD	SURPIRSE		AZ	85387			
(Owner's l	Mailing Address)	(City)	(State)	(Zip Code)			
DENNIS BRODERICK		Den	WPBI	ode	ue			
	ame - Please Print)		(Owner's Signat		w %			
13139 N 21ST AVENUE	Mailing Address) VNOZINY 'XIN	30HPHOENIX		AZ	85029			
(Owner's l			City)	(State)	(Zip Code)			
GLENN MELLOTT	10:01 A 82 30	JA 8105	Wal dies	2				
	ame - Please Print)	ZA MTO	(Owner's Signat	ure)				
PO BOX 1603	STATE OFFICE		,	AZ	86337			
	Mailing Address)	(City)	(State)	(Zip Code)			
(Continued on page 2)								

Form 3830-2 (January 2017)

UNITED STATES DEPARTMENT OF THE INTERIOR BUREAU OF LAND MANAGEMENT



FORM APPROVED OMB NO. 1004-0114 Expires: January 31, 2020

MAINTENANCE FEE WAIVER CERTIFICATION

SEE INSTRUCTIONS ON PAGE 2

- 1. This small miner waiver is filed for the assessment year beginning on September 1, 2018 and ending on September 1, 2019
- The undersigned and all related parties owned ten or fewer mining claims, mill, or tunnel sites located and maintained on Federal lands in the United States of America on September 1, 2018.
- 3. The undersigned have performed the assessment work required by law for each mining claim listed prior to filing this waiver and understand that by filing this form, the undersigned must file an affidavit of assessment work with the Bureau of Land Management (BLM) by the December 30th following the filing of this waiver.
- 4. The undersigned understand that if the assessment work obligation has not yet come due under 30 U.S.C. 28 (for those claims in their first assessment year only), a notice of intent to hold reciting this condition must be recorded by the December 30th following the filing of this waiver.
- 5. The undersigned understand that mill and tunnel sites may also be listed on this waiver and be waived from payment of the maintenance fee, and that a notice of intent to hold for these sites is required to be filed with the BLM by the December 30th following the filing of this waiver.
- 6. The undersigned understand and acknowledge that pursuant to 43 U.S.C. 1212 and 18 U.S.C. 1001, the filing or recording of a false, fictitious, or fraudulent document with the BLM may result in a fine of up to \$250,000, a prison term not to exceed five years, or both.
- 7. The mining claims, mill or tunnel sites for which this waiver from payment of the maintenance fees is requested are:

CLAIM OR SITE NAME	BLM RECORDATION SERIAL NUMBER			
1. BC GOLD #4		AMC 395867		
2.				
3.				
4.				
5.				
6.				
7.				
8.		 		
9.				
10.				
The owner(s) (claimants) of the above mining claims and sites are:				
Deanna Pressley	GZ.	Junle	<u></u>	
(Owner's Name - Please Print)		(Owner's	Signature)	
8803 W. SELDON LN.	PEORIA	(AZ	85345
(Owner's Mailing Address)		(City)	(State)	(Zip Code)
Dawn Allison	100	0012		
(Owner's Name - Please Print)		(Owner's	Signature)	
15129 W. Roy Rogers Road	Surprise		AZ	85387
(Owner's Mailing Address)		(City)	H (State	Z(Zip Code)
			E NO	REC
(Owner's Name - Please Print)		(Owner's	Signature)	TATE
(Owner's Mailing Address)		(City)	R Z (State)	Zip Code)
			: 28	CE
(Owner's Name - Please Print)	-	(Owner's		***************************************
(Owner Straine TreaseTime)				

	5.				v				
SIGNATURE REQUIRED BY EACH INDIVIDUAL FOR THE CLAIMS LISTED BELOW:									
BRODERICK, DENNIS	AMC389633	AMC399772	AMC399773	AMC413461	AMC413462	AMC395867			
PRESSLEY, DEANNA	AMC395867								
ALLISON, DAWN	AMC395867								

RECEIVED
REM AZ STATE OFFICE
2018 NOV 27 A 11: 28

PHOENIX, ARIZONA



United States Department of the Interior

BUREAU OF LAND MANAGEMENT
Arizona State Office
One North Central Avenue, Suite 800
Phoenix, Arizona 85004-4427
www.blm.gov/az/
OCT 2 9 2018



RECEIVED
REC

In Reply Refer To: 3800 (9200) BS AMC389633, AMC399772, AMC413461, AMC395867

CERTIFIED MAIL - RETURN RECEIPT REQUESTED No. 9214 8901 9403 8374 2592 97

NOTICE

JIM & DEANNA PRESSLEY 8803 W SELDON LN

PEORIA, AZ 85345

This Notice Affects Those Claims

Shown in the Block Below.

AMC389633, AMC399772, AMC399773, AMC413461, AMC413462, AMC395867 BC GOLD #3, BC GOLD #5, BC GOLD #6, CW'S PLACE, INDIAN CREEK, BC GOLD #4

Maintenance Fee Waiver Held for Rejection

This office received the Maintenance Fee Waiver Certification (waiver) for the above listed mining claim(s). The waiver is not properly completed and does not meet the annual filing requirements.

In accordance with 43 Code of Federal Regulations (CFR) 3835.10, the name, address, and original signatures of all owners of the mining claim must be included on the waiver form. Please correct the discrepancy as noted below:

Not all owners of the mining claims have signed the document. Please obtain the missing signatures on the enclosed copy of the waiver.

In order to correct the defect in the waiver, per 43 CFR 3835.93, you must provide this office with the requested information within 60 days of your receipt of this notice. If you are unable to provide this information, you have the option of paying the annual maintenance fee of \$155 per claim (\$155 per 20 acres for placer claims larger than 20 acres). If we do not receive the requested corrections or the maintenance fees within the 60 day time frame, the claim(s) will be declared forfeited and closed.

Sincerely,

Lucas Lucero

Deputy State Director

Lands, Minerals and Energy Division

TM AZ STATE OFFICE

Form 3830-2 (January 2017)

UNITED STATES DEPARTMENT OF THE INTERIOR BUREAU OF LAND MANAGEMENT

ES;

FORM APPROVED
OMB NO. 1004-0114
Expires: January 31, 2020

BLM RECORDATION SERIAL NUMBER

MAINTENANCE FEE WAIVER CERTIFICATION

SEE INSTRUCTIONS ON PAGE 2

- 1. This small miner waiver is filed for the assessment year beginning on September 1, 2018 and ending on September 1, 2019. 3956 2. The undersigned and all related parties owned ten or fewer mining claims, mill, or tunnel sites located and maintained on Federal lands in the United States
- of America on September 1, 2018 .

 3. The undersigned have performed the assessment work required by law for each mining claim listed prior to filing this waiver and understand that by filing this form,
- the undersigned must file an affidavit of assessment work with the Bureau of Land Management (BLM) by the December 30th following the filing of this waiver.

 4. The undersigned understand that if the assessment work obligation has not yet come due under 30 U.S.C. 28 (for those claims in their first assessment year only), a notice of intent to hold reciting this condition must be recorded by the December 30th following the filing of this waiver.
- 5. The undersigned understand that mill and tunnel sites may also be listed on this waiver and be waived from payment of the maintenance fee, and that a notice of intent to hold for these sites is required to be filed with the BLM by the December 30th following the filing of this waiver.
- The undersigned understand and acknowledge that pursuant to 43 U.S.C. 1212 and 18 U.S.C. 1001, the filing or recording of a false, fictitious, or fraudulent document with the BLM may result in a fine of up to \$250,000, a prison term not to exceed five years, or both.
- 7. The mining claims, mill or tunnel sites for which this waiver from payment of the maintenance fees is requested are:

CLAIM OR SITE NAME

l. BC GOLD #3	AMC 389633				
2. BC GOLD #5	AMC 399772				
3. BC GOLD #6	AMC 399773				
4. CW'S PLACE	AMC 413461				
5. INDIAN CREEK	AMC 413462				
5. BC GOLD #4	AMC 395	867			
7.		•			
3.					
).					
10.					
The owner(s) (claimants) of the above mining claims and sites are:	1				
JIM PRESSLEY					
(Owner's Name - Please Print)	(Owner	's Signature)			
8803 W. SELDON LN.	PEORIA	AZ	85345		
(Owner's Mailing Address)	(City)	(State)	(Zip Code)		
ROBERT ALLISON					
(Owner's Name - Please Print)	(Owner	r's Signature)			
	(Owner SURPIRSE	r's Signature)	85387		
(Owner's Name - Please Print)					
(Owner's Name - Please Print) 15129 W ROY ROGERS ROAD	SURPIRSE	AZ			
(Owner's Name - Please Print) 15129 W ROY ROGERS ROAD (Owner's Mailing Address) DENNIS BRODERICK (Owner's Name - Please Print)	SURPIRSE (City)	AZ			
(Owner's Name - Please Print) 15129 W ROY ROGERS ROAD (Owner's Mailing Address) DENNIS BRODERICK (Owner's Name - Please Print)	SURPIRSE (City)	AZ (State)			
(Owner's Name - Please Print) 15129 W ROY ROGERS ROAD (Owner's Mailing Address) DENNIS BRODERICK (Owner's Name - Please Print)	SURPIRSE (City)	AZ (State)	(Zip Code)		
(Owner's Name - Please Print) 15129 W ROY ROGERS ROAD (Owner's Mailing Address) DENNIS BRODERICK (Owner's Name - Please Print)	City) (Owner PHOENIX (City)	AZ (State)	(Zip Code)		
(Owner's Name - Please Print) 15129 W ROY ROGERS ROAD (Owner's Mailing Address) DENNIS BRODERICK (Owner's Name - Please Print) 13139 N 21ST AVENUE (Owner's Mailing Address) GLENN MELLOTT 10:01 ▼ 87 90 €	City) (Owner PHOENIX (City)	AZ (State)	(Zip Code)		
(Owner's Name - Please Print) 15129 W ROY ROGERS ROAD (Owner's Mailing Address) DENNIS BRODERICK (Owner's Name - Please Print) 13139 N 21ST AVENUE (Owner's Mailing Address) GLENN MELLOTT 10:01 ¥ 87 90 1	City) (Owner PHOENIX (City)	AZ (State) S's Signature) AZ (State)	(Zip Code)		



United States Department of the Interior

BUREAU OF LAND MANAGEMENT
Arizona State Office
One North Central Avenue, Suite 800
Phoenix, Arizona 85004-4427
www.blm.gov/az/
OCT 2 9 2018



In Reply Refer To: 3800 (9200) BS

AMC389633, AMC399772, AMC413461, AMC395867

CERTIFIED MAIL - RETURN RECEIPT REQUESTED No. 9214 8901 9403 8374 2592 97

NOTICE

JIM & DEANNA PRESSLEY 8803 W SELDON LN PEORIA. AZ 85345 This Notice Affects Those Claims

Shown in the Block Below.

AMC389633, AMC399772, AMC399773, AMC413461, AMC413462, AMC395867 BC GOLD #3, BC GOLD #5, BC GOLD #6, CW'S PLACE, INDIAN CREEK, BC GOLD #4

Maintenance Fee Waiver Held for Rejection

This office received the Maintenance Fee Waiver Certification (waiver) for the above listed mining claim(s). The waiver is not properly completed and does not meet the annual filing requirements.

In accordance with 43 Code of Federal Regulations (CFR) 3835.10, the name, address, and original signatures of all owners of the mining claim must be included on the waiver form. Please correct the discrepancy as noted below:

Not all owners of the mining claims have signed the document. Please obtain the missing signatures on the enclosed copy of the waiver.

In order to correct the defect in the waiver, per 43 CFR 3835.93, you must provide this office with the requested information within 60 days of your receipt of this notice. If you are unable to provide this information, you have the option of paying the annual maintenance fee of \$155 per claim (\$155 per 20 acres for placer claims larger than 20 acres). If we do not receive the requested corrections or the maintenance fees within the 60 day time frame, the claim(s) will be declared forfeited and closed.

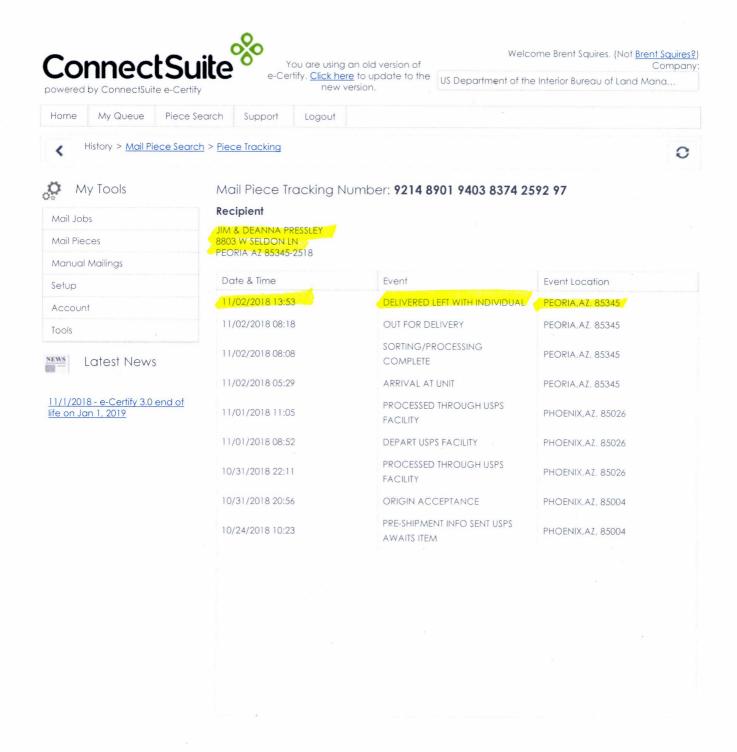
If additional information is required, please contact Brent Squires at 602-417-9397. Please include your AMC serial number(s) on all correspondence.

Sincerely,

Lucas Lucero

Deputy State Director

Lands, Minerals and Energy Division



© 2017 Connect-Suite.com.
Release: v4.21
|WIN-9K20P4JQE6N|

Form 3830-2 (January 2017)

UNITED STATES DEPARTMENT OF THE INTERIOR BUREAU OF LAND MANAGEMENT



Ex

3 89 63 3 3 9 9 11 3 4 1 3 4 6 1 FORM APPROVED OMB NO. 1004-0114 Expires: January 31, 2020 44 93 68

MAINTENANCE FEE WAIVER CERTIFICATION

SEE INSTRUCTIONS ON PAGE 2

1. This small miner waiver is filed for the assessment year beginning on September 1, 2018 and ending on September 1, 2019 . 39567

The undersigned and all related parties owned ten or fewer mining claims, mill, or tunnel sites located and maintained on Federal lands in the United States of America on September 1, <u>2018</u>.

- 3. The undersigned have performed the assessment work required by law for each mining claim listed prior to filing this waiver and understand that by filing this form, the undersigned must file an affidavit of assessment work with the Bureau of Land Management (BLM) by the December 30th following the filing of this waiver.
- 4. The undersigned understand that if the assessment work obligation has not yet come due under 30 U.S.C. 28 (for those claims in their first assessment year only), a notice of intent to hold reciting this condition must be recorded by the December 30th following the filing of this waiver.
- 5. The undersigned understand that mill and tunnel sites may also be listed on this waiver and be waived from payment of the maintenance fee, and that a notice of intent to hold for these sites is required to be filed with the BLM by the December 30th following the filing of this waiver.
- 6. The undersigned understand and acknowledge that pursuant to 43 U.S.C. 1212 and 18 U.S.C. 1001, the filing or recording of a false, fictitious, or fraudulent document with the BLM may result in a fine of up to \$250,000, a prison term not to exceed five years, or both.
- 7. The mining claims, mill or tunnel sites for which this waiver from payment of the maintenance fees is requested are:

CLAIM OR SITE NAME	BLM REC	ORDATION SERIA	LNUMBER
BC GOLD #3	AMC 389633	(913	
BC GOLD #5	AMC 399772	.)	ı
BC GOLD #6	AMC 399773		
CW'S PLACE	AMC 413461		
INDIAN CREEK	AMC 413462		
MISSING LINK	AMC 449368	/	
BC GOLD #4	AMC 399	5867	
e owner(s) (claimants) of the above mining claims and sites are:			
() ()	11		
M PRESSLEY	(Inh)	fulln	1
(Owner's Name - Please Print)	(r's Signature)	
803 W. SELDON LN.	PEORIA	AZ	85345
(Owner's Mailing Address)	(City)	(State)	(Zip Code)
OBERT ALLISON	Rott Mi	· \	
(Owner's Name - Please Print)		r's Signature)	
5129 W ROY ROGERS ROAD	SURPIRSE	AZ	85387
(Owner's Mailing Address)	(City)	(State)	(Zip Code)
(Owner's Name - Please Print)	(Owne	r's Signature)	
	PHOENIX, AR	AZ	85029
(Owner's Mailing Address)	(City)	(State)	(Zip Code)
7 10:01	ZOLO AUG 28 A		
(Owner's Name - Please Print)	TIMIC 77 W D (Owner	r's Signature)	
FNTEREN	BIM V S Z V VECEINE	AZ	86337
(Owner's Mailing Address)	(City)	(State)	(Zip Code)

(Owner's Name - Please Print)	(Own	er's Signature)	
(Owner's Mailing Address)	(City)	(State)	(Zip Code
(Owner's Name - Please Print)	(Owr	er's Signature)	
(Owner's Mailing Address)	(City)	(State)	(Zip Code)
(Owner's Name - Please Print)	(Owr	ner's Signature)	
(Owner's Mailing Address)	(City)	(State)	(Zip Code
(Owner's Name - Please Print)	(Own	er's Signature)	
(Owner's Mailing Address)	(City)	(State)	(Zip Code)

INSTRUCTIONS

- 1. This certification is made under the provisions of 43 U.S.C. § 1744 and 30 U.S.C. §28-28k and the regulations thereunder (43 CFR Part 3830).
- 2. The claimant(s) must fill in the dates in paragraph 1 for the beginning and ending of the assessment year for which this waiver is sought.
- 3. The claimant(s) must fill in the date in paragraph 2 for the beginning of the assessment year for which this waiver is sought.
- 4. All claim and site names and BLM serial numbers must be listed for the mining claims, mill sites, and tunnel sites for which the waiver is sought.
- 5. All owners of the mining claims, mill sites, and tunnel sites and their addresses must be given.

false, fictitious or fraudulent statements or representations as to any matter within its jurisdiction.

- 6. This waiver form must be signed by all the claimants or their designated agent, in original form. If an agent is designated, a notarized designation of agent, signed by all of the claimants with proper address given, must be submitted with this waiver.
- 7. This form must be filed no later than September 1st for the upcoming assessment year in the BLM State Office where the mining claims or sites are recorded, or the waiver cannot be granted by the BLM. (Example: To obtain a waiver for the assessment year 2012, which begins on September 1, 2011, you must qualify for and file for a waiver no later than September 1, 2011, in the proper BLM State Office.)
- 8. For all mining claims which require assessment work, you must record an affidavit of labor on or before the December 30th immediately following the filing of this waiver. For all other mining claims or sites waived, you must record a notice of intent to hold on or before the December 30th immediately following the filing of this waiver.
- 9. Mill and tunnel sites may also be listed on this waiver and be waived from payment of the maintenance fee. A notice of intent to hold for these sites is required to be filed by the December 30th following the filing of this waiver.

SIM AZ STATE OFFICE AND SONA AND SECEIVED


200: AMC389633: BS

CERTIFIED MAIL.

PHOENIX

AZ SEZ

USPS CERTIFIED MAIL US Department of the Interior Bureau of Land Management 1 N Central Ave Ste 800 Phoenix, AZ 85004



9214 8901 9403 8374 2592 59

DENNIS BRODERICK 13139 N 21ST AVE PHOENIX AZ 85029-1608

__ - -555 6666665555451347

NIXIE

850 DE 1

0011/21/18

RETURN TO SENDER UNCLAIMED UNABLE TO FORWARD

BC: 85004442700

• •	. •		()	AMC 389633
When Recorded Return Document to: Jim Pressley				395 86 1
8803 W. Seldon Ln.				399773
Peoria, AZ 85345				413461
				436647
☐ Check here is this is a change of address.				437916
Telephone: 602-882-8473				951110
E-mail address: japdep@aol.com				
AFFIDAVIT OF PERFORMANCE OF ANNUAL	WORK	[]		
				7 2

BLM Date Stamp

State <u>AZ</u> Zip <u>853</u>45 being duly sworn, depose and say that I am a citizen of the United States, more than eighteen years of age, and that all of the facts set forth in this affidavit, subject to the provisions and penalties of 18 U.S.C. 1001 pertaining to the filing of false, fictitious, or fraudulent statements with the United States, are true and correct according to the best of my knowledge, information and belief.

Maricopa

4. Owner's name and address (If not shown in Items 1-3 above).

County

1. State of Arizona, County of Yavapai

Jim Pressley

3. Reside at (Address) 8803 W. Seldon Ln.

2. I (Name)

City

Peoria

5. That I am personally acquainted with the mining claim(s). The work and improvements were made by and at the expense of the owner(s) of said claim(s). Said contiguous group of claims, listed on this document, are situated in the

Yavapai (optional) Mining District; _____ County, Arizona.

Line No.	AMC NUMBER	CLAIM/SITE NAME	COUNTY RECORDER DATA (If available)	TWP	RNG	SEC
1	389633	BC Gold #3	B4584 P355 03/28/2008	9N	2E	21
2	399773	BC Gold #6	B4730 P4 03/19/2010	9N	2E	21
3	436647	MISSING LINK amended	2016-0045175 NML 09/12/2016	9N	2E	21
4						
5						
6		a a		į.		



				BLM Date Stamp		PHOENIX. ARIZONA	2017 DEC 13 A 11: 04	RECEIVED NAT STATE OFFICE
7							1	
8								
9					-			
10								
contig	uous group o the following p Mellott, Robe	upon one or more of a contig f claims for the benefit of all, persons were employed to pe ert Allison, Dennis Broderick improvements performed we	not including the lerform the work are, Mike Tomlin.	ocation work	ents describ	ped herein:	Jim P	ressley
	12/12/11	7						
	d://///	Signature:	ng si	10th	· . \	00001		
_	Tames	SWORN TO before me, a No	otary Public, this _	10	day of _	KCPMBU	20/_	7
3y: Notary F	Public	urah Willia	m	,		Notary F	ah William Public - Ar	s izona
My Com	nmission Expi	res1/20/20	3 0			My Com	copa Cour mission Ex ober 20, 20	xpires I
Arizona	of Land Man a State Office m.gov/az		No. of Cl Check No Receipt N For BLM	o.: <u>CC</u> No.: 404	x \$ Init	10 =		

When Re		n Document to:				
	/. Seldon Ln.					
	AZ 85345					
	ck here is this e: _602-882-8	is a change of address.				
		lep@aol.com			sa a sa arriva d	
	/IT OF PEDEC	DRMANCE OF ANNUAL W	IOPK	-		·
AFFIDAV	II OF PERFO	DRIMANCE OF ANNUAL W	JORK	8	PHOENIX, ARIZON	2017 (
1. State o	of Arizona, Cou	unty of <u>Yavapai</u>	ss:	BLM		AZS
2. I (Nam	e) <u>Jim Pre</u>	essley		Date Stamp	× ,	THE NEW YEAR
3. Reside	at (Address)	8803 W. Seldon Ln.	9		Ŕ	D O
	***************************************		*		2	FFICE
City Pe	oria	CountyMa	ricopa		>	
eighteen U.S.C. 10 correct ac 4. Owner	years of age, a 001 pertaining ecording to the 's name and a	being duly sworn, de and that all of the facts set to the filing of false, fictitious best of my knowledge, information of the facts of	forth in this affidavit, sub is, or fraudulent statement ormation and belief. ins 1-3 above) claim(s). The work and	ents with the Unite	ons and per d States, ar	nalties of 18 e true and and and at the
	*	(optional) Mining District;	Yavapai	Count	y, Arizona.	
Line No.	AMC NUMBER	CLAIM/SITE NAME	COUNTY RECORDED DATA (If available)	ER TWP	RNG	SEC
1	395867	BC Gold #4	B4647 P971 02/09/2009	9N	2E	16,17
2	399772	BC Gold #5	B4730 P3 03/19/2010	9N	2E	21
			- x			



4

5

6

	BLM Date Stamp		PHOENIX, ARIZONA	2011 DEC 13 A 11: 04	RECEIVED
7					
8					
9	9				
10					
upon said claim(s) or upon one or more of a contiguous a contiguous group of claims for the benefit of all, not income. 7. That the following persons were employed to perform Glenn Mellott, Robert Allison, Dennis Broderick, Mike 8. That the work and improvements performed were: R	cluding the location work the work and improvem Tomlin.	ents describ	oed hereir	ո։ <u>Jim ƙ</u>	Pressley
9. Dated:////////////////////Signature:////////////////////////////////////	July	1			8
SUBSCRIBED AND SWORN TO before me, a Notary P	Public, this 1944	day of <u></u>	ecemb	2/20	7
By: James Pressley				rah Milli	
Notary Public <u>warah</u> William	J		Notary Ma	arah Willia / Public - / ricopa Co	Arizona untv
My Commission Expires 11/20/2020			My Cor Nove	mmission ember 20,	Expires 2020
· · · · · · · · · · · · · · · · · · ·					

Jim Pre 8803 W.							
	Seldon Ln.						
Peoria, A	Z 85345						
Chec	k here is this	is a change of address.					
elephone	e: 602-882-8	473					
	dress: japde						
man aa	u. 000						
CCID AV	IT OF DEDEC	DESCRIPTION OF ANNUAL 186	ODK				
FFIDAV	II OF PERFO	PRMANCE OF ANNUAL W	ORK		-0	10	20
		V			H	2017	3
State of	f Arizona, Cou	unty of <u>Yavapai</u>	ss:	BLM	HOENIX, ARIZONA	DEC	77
I (Name	e)Jim Pre	ssley		Date Stamp	><	w	SH
Reside	at (Address)	8803 W. Seldon Ln.			A		H
					27	\supset	200
					9		FIC
ity Ped	oria	CountyMai	ricopa		D	10	F
tate AZ		and that all of the facts set for		ject to the prov	isions and p	enalties	of 1
tate AZ ghteen y S.C. 100 prrect ac Owner's	vears of age, a 01 pertaining cording to the s name and a am personally of the owner(s		orth in this affidavit, subs, or fraudulent statemermation and belief. as 1-3 above). claim(s). The work and iguous group of claims, Yavapai	improvements listed on this c	visions and p nited States, were made	enalties are true by and e situate	e of 18 and
tate AZ ghteen y S.C. 100 prrect ac Owner's	vears of age, a 01 pertaining cording to the s name and a	and that all of the facts set for the filing of false, fictitious best of my knowledge, infoddress (If not shown in Item acquainted with the mining) of said claim(s). Said continuous facts and claim(s).	orth in this affidavit, subs, or fraudulent statemermation and belief. ss 1-3 above). claim(s). The work and iguous group of claims,	improvements listed on this c	were made locument, are	enalties are true by and e situate.	s of 1 e and
tate AZ ghteen y .S.C. 100 orrect ac Owner's	years of age, a 01 pertaining cording to the s name and a am personally of the owner(s	and that all of the facts set for the filing of false, fictitious best of my knowledge, info ddress (If not shown in Item acquainted with the mining) of said claim(s). Said continuous (optional) Mining District;	crith in this affidavit, subs, or fraudulent statement in and belief. It is 1-3 above). claim(s). The work and iguous group of claims, Yavapai COUNTY RECORDS	improvements listed on this c	were made locument, are unty, Arizona	by and e situate.	s of 1 e and at the
tate AZ ghteen y S.C. 100 orrect ac Owner's That I a kpense of Line No.	vears of age, a 01 pertaining cording to the s name and ac am personally of the owner(s	and that all of the facts set for the filing of false, fictitious best of my knowledge, info ddress (If not shown in Item acquainted with the mining) of said claim(s). Said continuous (optional) Mining District; CLAIM/SITE NAME	claim(s). The work and iguous group of claims, Yavapai COUNTY RECORDED DATA (If available) B4860 P952	improvements listed on this co	were made locument, are unty, Arizona	by and e situate.	at the
tate AZ ghteen y S.C. 100 orrect ac Owner's That I a spense of Line No.	vears of age, a 01 pertaining cording to the s name and ac am personally of the owner(s	and that all of the facts set for the filing of false, fictitious best of my knowledge, info ddress (If not shown in Item acquainted with the mining) of said claim(s). Said continuous (optional) Mining District; CLAIM/SITE NAME	claim(s). The work and iguous group of claims, Yavapai COUNTY RECORDED DATA (If available) B4860 P952	improvements listed on this co	were made locument, are unty, Arizona	by and e situate.	at the
That I a cpense of No.	vears of age, a 01 pertaining cording to the s name and ac am personally of the owner(s	and that all of the facts set for the filing of false, fictitious best of my knowledge, info ddress (If not shown in Item acquainted with the mining) of said claim(s). Said continuous (optional) Mining District; CLAIM/SITE NAME	claim(s). The work and iguous group of claims, Yavapai COUNTY RECORDED DATA (If available) B4860 P952	improvements listed on this co	were made locument, are unty, Arizona	by and e situate.	at the



6

				BLM Date Stamp		PHOENIX, ARIZONA	2011 DEC 13 A 11: 04	RECEIVED
7								
8								
9		2						×
10								
a contiç 7. That Glenn	the following public, Robe	upon one or more of a contig f claims for the benefit of all, persons were employed to pe ert Allison, Dennis Broderick improvements performed we	not including the lear erform the work an , Doug Teutch, M	ims for the bocation work d improvement like Krisher,	enefit of all, ents describ Mike Toml	, wholly or ped herein lin.	partly	outside o
			, ()					
9. Date	d:/ <i>]</i> ////(☑ Signature:	my	My	,			
-	_	SWORN TO before me, a No	tary Public, this _	194	day of $\Delta \ell$	cemba	20 <u>/</u>	7
Notary	Public	rah Willia	m			Notary P Marica My Comm	opa Cour	rizona nty xpires
Arizona	of Land Man a State Office m.gov/az	agement		.: <u>CC</u> o.: <u>404</u>	Init	10 =		

When Red Jim Pre		Document to:					
	Seldon Ln.						
Peoria, A	Z 85345						
	k here is this i	s a change of address.					
	dress: japde						¥
							~
\FFIDAV	IT OF PERFO	RMANCE OF ANNUAL W	/ORK				
. State of	f Arizona, Cou	nty ofYavapai	ss:	BLM		PHO	
. I (Name	e) Jim Pres	ssley		Date Stamp			DEC SEC
. Reside	at (Address) _	8803 W. Seldon Ln.				×	T A
						PHOENIX, ARIZON	A II: 0
City Ped	oria	CountyMa	aricopa			2	FIGH
ighteen y J.S.C. 10 correct ac J. Owner's	rears of age, a 01 pertaining to cording to the s name and ac	being duly sworn, do and that all of the facts set to the filing of false, fictition best of my knowledge, infeddress (If not shown in Iter acquainted with the mining) of said claim(s). Said con (optional) Mining District	forth in this affidavit, sulus, or fraudulent statemormation and belief. ns 1-3 above) g claim(s). The work and tiguous group of claims	bject to the ents with the	provision e United ents were nis docur	s and pen States, are	alties of 18 e true and
Line No.	AMC NUMBER	CLAIM/SITE NAME	COUNTY RECORD DATA (If available)	ER	TWP	RNG	SEC
INO.				Market Cold Cold And	100 000 00 400		
1	413462	Indian Creek	B4860 P952 02/09/2012		10N	5W	25
2	413462	Indian Creek			10N	5W	25



5

6

	RECEIVED								
7									
8									
9									
10									
upon said claim(s) or upon one or more of a contiguous group of claims for the benefit of all, wholly or partly outside of a contiguous group of claims for the benefit of all, not including the location work. 7. That the following persons were employed to perform the work and improvements described herein: Jim Pressley Glenn Mellott, Robert Allison, Dennis Broderick, Doug Teutch, Mike Tomlin. 8. That the work and improvements performed were: Road repair, soil and gravel sampling, debris removal									
9. Dated:////// Signature:	/ elly								
SUBSCRIBED AND SWORN TO before me, a Notary F	Public, this 12th day of <u>Bocomber</u> 20 17								
By: James Pressley Notary Public Leviah Williams	Sarah Williams Notary Public - Arizona Maricopa County My Commission Expires								
My Commission Expires	November 20, 2020								
Ruroau of Land Management	No. of Claims: x \$10 =								
Bureau of Land Management Arizona State Office www.blm.gov/az	Check No.: Init Receipt No.:								
WWW.Dim.gov/az	For BLM Use Only								

When Re		Document to:				
	V. Seldon Ln.					
	AZ 85345	· · · · · · · · · · · · · · · · · · ·				
☐ Che	ck here is this	is a change of address.				
	ne: 602-882-8					
	ddress: japd					
AFFIDA\	/IT OF PERFO	DRMANCE OF ANNUAL W	ORK		72	2011 Z
1. State o	of Arizona, Cou	unty of <u>Yavapai</u>	ss:	BLM	E E	A Z C
2. I (Nam	e) Jim Pre	ssley		Date Stamp	× ×	0,6
3. Reside	e at (Address)	8803 W. Seldon Ln.		Stamp	PHOENIX, ARIZON	TATE
					718	00
D-						FFIC H: 0
City Pe	eoria	CountyMa	ricopa			E m
correct ad	ccording to the	to the filing of false, fictitious best of my knowledge, info ddress (If not shown in Item	ormation and belief. ns 1-3 above).			
		acquainted with the mining) of said claim(s). Said cont				
		_ (optional) Mining District;	Yavapai	Cour	nty, Arizona.	
Line No.	AMC NUMBER	CLAIM/SITE NAME	COUNTY RECORD DATA (If available)	ER TWP	RNG	SEC
98 1	437916	Nuggethunting #1	2016-0018891 04/21/2016	9N	5W	12
98 2	437917	Nuggethunting #2	2016-0018892 04/21/2016	9N	5W	12
3			*			
4						
5	×					
6	,	la la				
	•	•				1:



	BLM Date Stamp		OENIX, ARIZON	RECEIVED SIMAZ SIATE OFFICE
7			***************************************	
8				
9				
10				
September 1, 20 17 at least \$ 200 dollar upon said claim(s) or upon one or more of a contiguous a contiguous group of claims for the benefit of all, not in 7. That the following persons were employed to perform Glenn Mellott, Robert Allison, Dennis Broderick, Mike 8. That the work and improvements performed were: R	cluding the location work the work and improvem Tomlin.	enefit of all, ents describ	wholly or ed herein	partly outside o
9. Dated: 1/2/17 Signature:	Inlan			·
SUBSCRIBED AND SWORN TO before me, a Notary F	Public, this 12th	day of <u>De</u>	cember	20_17
By: <u>Sames A. Pressley</u> Notary Public <u>Swiah Williams</u> My Commission Expires 11 20 2000			Notary Pu Marico My Comm	n Williams ublic - Arizona pa County sission Expires per 20, 2020
Bureau of Land Management Arizona State Office www.blm.gov/az	No. of Claims: Check No.: C Receipt No.:	x \$ Init !/226	10 =	

United States Department of the Interior Bureau of Land Management

Receipt

DIV OF LANDS, MINRLS & ENERGY ONE N CENTRAL AVE PHOENIX, AZ 85004 -4427 Phone: 602-417-9200

No:

4041226

Transaction #: 4152454
Date of Transaction: 12/13/2017

CUSTOMER:

JAMES A PRESSLEY
8803 W SELDON LN
PEORIA,AZ 85345 US

LINE #	QTY	DESCRIPTION	REMARKS	UNIT PRICE	TOTAL	
1	1.00	LOCATABLE MINERALS / MINING CLAIMS- NOT NEW-UNADJUD,ONE AUTH NO. ONLY / MINING CLAIM MONEY RECEIVED CASES: AMC389633/\$90.00	2017 POL (9)	- n/a -	90.00	
	TOTAL:					

w	PAYMENT INFORMATION									
NOTE: It	NOTE: Items will appear on credit card statement as "Bureau of Land Mgmt CO".									
1	AMOUNT:	90.00	POSTMARKED:	N/A						
	TYPE:	CREDIT CARD	RECEIVED:	12/13/2017						
	NAME:	PRESSLEY, JAMES A 8803 W SELDON LN PEORIA AZ 85345 US								
		XXXXXXXXXX4008	AUTH CODE:	186891						
	NAME ON CARD:	JAMES A PRESSLEY	p.							
	EXPIRES:	04/2020								
	SIGNATURE:									

REMARKS	N	as:

This receipt was generated by the automated BLM Collections and Billing System and is a paper representation of a portion of the official electronic record contained therein.

Form 3830-2 (January 2017)

UNITED STATES DEPARTMENT OF THE INTERIOR BUREAU OF LAND MANAGEMEN

MAINTENANCE FEE WAIVER CERTIFICATION

FORM APPROVED OMB NO. 1004-0114

Expires: January 31, 2020

BLM RECORDATION SERIAL NUMBER

SEE INSTRUCTIONS ON PAGE 2

- This small miner waiver is filed for the assessment year beginning on September 1, 2017 and ending on September 1, 2018
- The undersigned and all related parties owned ten or fewer mining claims, mill, or tunnel sites located and maintained on Federal lands in the United States of America on September 1, 2017
- The undersigned have performed the assessment work required by law for each mining claim listed prior to filing this waiver and understand that by filing this form, the undersigned must file an affidavit of assessment work with the Bureau of Land Management (BLM) by the December 30th following the filing of this waiver.
- The undersigned understand that if the assessment work obligation has not yet come due under 30 U.S.C. 28 (for those claims in their first assessment year only), a notice of intent to hold reciting this condition must be recorded by the December 30th following the filing of this waiver.
- The undersigned understand that mill and tunnel sites may also be listed on this waiver and be waived from payment of the maintenance fee, and that a notice of intent to hold for these sites is required to be filed with the BLM by the December 30th following the filing of this waiver.
- The undersigned understand and acknowledge that pursuant to 43 U.S.C. 1212 and 18 U.S.C. 1001, the filing or recording of a false, fictitious, or fraudulent document with the BLM may result in a fine of up to \$250,000, a prison term not to exceed five years, or both.
- The mining claims, mill or tunnel sites for which this waiver from payment of the maintenance fees is requested are:

CLAIM OR SITE NAME

1. BC GOLD #3	AMC 389	9633	
2. BC GOLD #5	AMC 399	9772	
3. BC GOLD #6	AMC 399	Total ground	
4. CW'S PLACE	AMC 413	3461	The second
5. INDIAN CREEK	AMC 413	3462	N. P.
6. MISSING LINK	AMC 436	6647	ZA.
7. NUGGETHUNTING #1	AMC 437	7916	HA
8. NUGGETHUNTING #2	AMC 437	7917	
9.		D =	O
10.			m
The owner(s) (claimants) of the above mining claims and sites are:			
JIM PRESSLEY	(my	wille	
(Owner's Name - Please Print)		(Owner's Signature)	
8803 W. SELDON LN.	PEORIA	AZ	85345
(Owner's Mailing Address)	(City)	(State)	(Zip Code)
ROBERT ALLISON	Rote alles		
(Owner's Name - Please Print)		(Owner's Signature)	
15129 W ROY ROGERS ROAD	SURPIRSE	AZ	85387
(Owner's Mailing Address)	(City)	(State)	(Zip Code)
DENNIS BRODERICK			
(Owner's Name - Please Print)		(Owner's Signature)	
13139 N 21ST AVENUE	PHOENIX	AZ	85029
(Owner's Mailing Address)	(City)	(State)	(Zip Code)
GLENN MELLOTT			
(Owner's Name - Please Print)	- 1	(Owner's Signature)	
PO BOX 1603	SELIGMAN	AZ	86337
(Owner's Mailing Address)	(City)	(State)	(Zip Code)
(Continued on page 2)	yaar		

Form 3830-2 (January 2017)

DEPARTMENT OF THE INTERIOR BUREAU OF LAND MANAGEMENT

4111

FORM APPROVED OMB NO. 1004-0114 Expires: January 31, 2020

MAINTENANCE FEE WAIVER CERTIFICATION

SEE INSTRUCTIONS ON PAGE 2

- 1. This small miner waiver is filed for the assessment year beginning on September 1, 2017 and ending on September 1, 2018
- The undersigned and all related parties owned ten or fewer mining claims, mill, or tunnel sites located and maintained on Federal lands in the United States of America on September 1, 2017.
- 3. The undersigned have performed the assessment work required by law for each mining claim listed prior to filing this waiver and understand that by filing this form, the undersigned must file an affidavit of assessment work with the Bureau of Land Management (BLM) by the December 30th following the filing of this waiver.
- 4. The undersigned understand that if the assessment work obligation has not yet come due under 30 U.S.C. 28 (for those claims in their first assessment year only), a notice of intent to hold reciting this condition must be recorded by the December 30th following the filing of this waiver.
- 5. The undersigned understand that mill and tunnel sites may also be listed on this waiver and be waived from payment of the maintenance fee, and that a notice of intent to hold for these sites is required to be filed with the BLM by the December 30th following the filing of this waiver.
- 6. The undersigned understand and acknowledge that pursuant to 43 U.S.C. 1212 and 18 U.S.C. 1001, the filing or recording of a false, fictitious, or fraudulent document with the BLM may result in a fine of up to \$250,000, a prison term not to exceed five years, or both.
- 7. The mining claims, mill or tunnel sites for which this waiver from payment of the maintenance fees is requested are:

CLAIM OR SITE NAME		BLM RECORDATION SERIAL NUMBER			
1. BC GOLD #3	V	AMC 389633			
2. BC GOLD #5		AMC 399772			
3. BC GOLD #6		AMC 399773			
4. CW'S PLACE		AMC 413461			
5. INDIAN CREEK		AMC 413462			11 22
6. MISSING LINK		AMC 436647			
7. NUGGETHUNTING #1		AMC 437916	7	70	Ę
8. NUGGETHUNTING #2	,	AMC 437917	0	700-	>
9.				5	SO CO
10.			-	W	39
The owner(s) (claimants) of the above mining claims and sites are:	•		RI 701	A IQ.	
JIM PRESSLEY			D	F	Ti Ci
(Owner's Name - Please Print)		(Owner's	Signature)	girana	
8803 W. SELDON LN.	PEORIA		P	AΖ	85345
(Owner's Mailing Address)	(City)		(S	state)	(Zip Code)
ROBERT ALLISON					
(Owner's Name - Please Print)		(Owner's	Signature)		
15129 W ROY ROGERS ROAD	SURPIRSE			١Z	85387
(Owner's Mailing Address)	(Ci	ty)	(S	state)	(Zip Code)
DENNIS BRODERICK DENNIS PRODERICK (Owner's Name - Please Print)	Denne	O PRO	Signature)	et	
13139 N 21ST AVENUE	PHOENIX			AΖ	85029
(Owner's Mailing Address)	(Cir	ty)	(S	state)	(Zip Code)
GLENN MELLOTT					
(Owner's Name - Please Print)		(Owner's	Signature)		
PO BOX 1603	SELIGMAN			١Z	86337
(Owner's Mailing Address)	(Ci	ty)	(S	tate)	(Zip Code)
Continued on page 2)					

RECEIVED MAZSTATE OFFICE

2017 AUG 23 A 10: 44

PHOENIX, ARIZONA

Form 3830-2 (January 2017)

UNITED STATES DEPARTMENT OF THE INTERIOR BUREAU OF LAND MANAGEMENT

MAINTENANCE FEE WAIVER CERTIFICATION

AM

FORM APPROVED OMB NO. 1004-0114 Expires: January 31, 2020

SEE INSTRUCTIONS ON PAGE 2

- 1. This small miner waiver is filed for the assessment year beginning on September 1, 2017 and ending on September 1, 2018
- 2. The undersigned and all related parties owned ten or fewer mining claims, mill, or tunnel sites located and maintained on Federal lands in the United States of America on September 1, 2017
- 3. The undersigned have performed the assessment work required by law for each mining claim listed prior to filing this waiver and understand that by filing this form, the undersigned must file an affidavit of assessment work with the Bureau of Land Management (BLM) by the December 30th following the filing of this waiver.
- 4. The undersigned understand that if the assessment work obligation has not yet come due under 30 U.S.C. 28 (for those claims in their first assessment year only), a notice of intent to hold reciting this condition must be recorded by the December 30th following the filing of this waiver.
- 5. The undersigned understand that mill and tunnel sites may also be listed on this waiver and be waived from payment of the maintenance fee, and that a notice of intent to hold for these sites is required to be filed with the BLM by the December 30th following the filing of this waiver.
- 6. The undersigned understand and acknowledge that pursuant to 43 U.S.C. 1212 and 18 U.S.C. 1001, the filing or recording of a false, fictitious, or fraudulent document with the BLM may result in a fine of up to \$250,000, a prison term not to exceed five years, or both.
- 7. The mining claims, mill or tunnel sites for which this waiver from payment of the maintenance fees is requested are:

CLAIM OR SITE NAME	BLM RECORDA	ATION SERIA	AL NUMBER	
1. BC GOLD #3	AMC 389633			
2. BC GOLD #5		AMC 399772		
3. BC GOLD #6		AMC 399773		
4. CW'S PLACE		AMC 413461		
5. INDIAN CREEK		AMC 413462		
6. MISSING LINK		AMC 436647		1.01
7. NUGGETHUNTING #1		AMC 437916		- 3
8. NUGGETHUNTING #2		AMC 437917	PH E	
9.			9 2	320
10.			× × ×	300
The owner(s) (claimants) of the above mining claims and sites are:			ARIZ	A S
JIM PRESSLEY			0 0	
(Owner's Name - Please Print)		(Owner's Sign	nature)	m
8803 W. SELDON LN.	PEORIA		AZ	85345
(Owner's Mailing Address)	(0	City)	(State)	(Zip Code)
ROBERT ALLISON		,		
(Owner's Name - Please Print)		(Owner's Sign	nature)	
15129 W ROY ROGERS ROAD	SURPIRSE		AZ	85387
(Owner's Mailing Address)	(0	City)	(State)	(Zip Code)
DENNIS BRODERICK				
(Owner's Name - Please Print)	. "	(Owner's Sign	nature)	
13139 N 21ST AVENUE	PHOENIX		AZ	85029
(Owner's Mailing Address)	(0	City)	(State)	(Zip Code)
GLENN MELLOTT	Q/M	1/4017		
(Owner's Name - Please Print)	111/	(Owner's Sign	nature)	
PO BOX 1603	SELIGMAN		AZ	86337
(Owner's Mailing Address)	(0	City)	(State)	(Zip Code)
(Continued on page 2)				

RECEIVED OF M AZ STATE OFFICE

2017 AUG 23 A 10: 44

PHOENIX, ARIZONA

)0	0
	Recorded Retui	rn Document to:				399	
	W. Seldon Ln.					,	
	a, AZ 85345				•	395	86
☐ Ch	neck here is this	s is a change of address.			1	413	9
Telepho	one: 602-882-	8473					
E-mail a	address: japo	dep@aol.com					
AFFIDA	VIT OF PERF	ORMANCE OF ANNUAL V	VORK				@
1. State	of Arizona, Co	unty of <u>Yavapai</u>	ss: B	LM	PHOENIX. ARIZONA	ZOIL DEC	LM AZ
2. I (Nar	me)Jim Pre	essley		ate	× ×		SEC
		8803 W. Seldon Ln.	Si	amp	D	12	AEV
0. 110010	ic at (riadicss)	- Coldon Elli			RIZ		E O
					9	=	퓌
City P	eoria	County Ma	aricopa		D	80	CE
U.S.C. 1 correct a	n years or age, 1001 pertaining according to the	and that all of the facts set	epose and say that I am a ci forth in this affidavit, subject is, or fraudulent statements ormation and belief. ns 1-3 above).	to the provision	ns and ner	nalties of	f 18
5. That I expense	am personally of the owner(s	acquainted with the mining of said claim(s). Said con (optional) Mining District;	claim(s). The work and implitiguous group of claims, liste Yavapai	d on this docur	e made by ment, are s	and at situated	the in the
Line No.	AMC NUMBER	CLAIM/SITE NAME	COUNTY RECORDER DATA (If available)	TWP	RNG	SEC	2
	290622	PC Cold #2	B4584 P355				

Line No.	AMC NUMBER	CLAIM/SITE NAME	COUNTY RECORDER DATA (If available)	TWP	RNG	SEC
1	389633	BC Gold #3	B4584 P355 03/28/2008	9N	2E	21
2	399773	BC Gold #6	B4730 P4 03/19/2010	9N	2E	21
3						
4						
5						
6						

DEC 1 3 2016 RAM

				BLM Date Stamp		PHOENIX, ARIZONA	2016 DEC 12 A 11: 08	RECEIVED BLM AZ STATE OFFICE
7							15	
8								
9								
10								
upon a con 7. Tha Glen	said claim(s) or tiguous group of the following part the following part Mellott, Robe	_ at least \$ _ 200 upon one or more of a contig f claims for the benefit of all, persons were employed to pe ert Allison, Dennis Broderick improvements performed we	not including the lo	ms for the bocation work	enefit of all, ents describ	wholly or p	Jim Pr	itside of
9. Dat	ed: <u>441/6</u>	Signature:	July	V				
		SWORN TO before me, a No	otary Public, this	12	day of $\underline{\mathcal{D}}$	ecember 2	0_1	
Notary	SameS Public Me Immission Expir	11 21 0 . 0	k K			OFFICIAL S TELISSA ANN Notary Public State MARICOPA CO ly Comm Expires N	CLARK of Arizona DUNTY	
Arizor	u of Land Mana na State Office olm.gov/az	s agement	No. of Clai Check No. Receipt No For BLM Us	:37262 .:: Cl		10 = <u>[d</u>		-

	ecorded Returessley	rn Document to:				
8803 V	V. Seldon Ln.					
Peoria,	AZ 8534 5					
☐ Che	eck here is this	s is a change of address.				
Telephor	ne: 602-882-	8473				
E-mail ad	ddress: japo	dep@aol.com				
AFFIDA	/IT OF PERF	ORMANCE OF ANNUAL W	/ORK	<u> </u>		
1. State of	of Arizona, Co	unty ofYavapai	SS:	BLM	30HG	8LM A
2. I (Name)jim Pressley			Date	HOENIX, ARIZONA	AZ S	
3. Reside at (Address) 8803 W. Seldon Ln.			Stamp	A	Z A	
					RIZ	A OF
City Pe	oria	CountyMa	ricopa		ONA	FFICE II: 08
correct ac	cording to the	and that all of the facts set to the filing of false, fictitious best of my knowledge, inforderess (If not shown in Item	s, or fraudulent stateme ormation and belief.	pject to the provision ents with the United	ns and per States, ar	nalties of 18 e true and
5. That I a	am personally of the owner(s	acquainted with the mining of said claim(s). Said cont (optional) Mining District;	iguous group of claims,	listed on this docur	e made by ment, are s	and at the
Line No.	AMC NUMBER	CLAIM/SITE NAME	COUNTY RECORDE DATA (If available)	ER TWP	RNG	SEC
1	395867	BC Gold #4	B4647 P971 02/09/2009	9N	2E	16,17
2	399772	BC Gold #5	B4730 P3 03/19/2010	9N	2E	21
3						
4						
5						
6						

	BLM Date Stamp		?HOENIX. ARIZONA	2016 DEC 12 A 11: 08	RECEIVED BLM AZ STATE DEFICE
7					
8					
9					
10					
6. That between the dates starting at 12 o'clock noon of September 1, 20 16 at least \$ 200 dollar upon said claim(s) or upon one or more of a contiguous a contiguous group of claims for the benefit of all, not in 7. That the following persons were employed to perform Glenn Mellott, Robert Allison, Dennis Broderick, Mile 8. That the work and improvements performed were:	ars worth of work and improse group of claims for the buncluding the location work must the work and improvement to Tomlin.	ovements v enefit of all, ents describ	vere done wholly or ed herein:	and per partly o	rformed utside of ressley
9. Dated: 12/13/16_ Signature:	helly				
SUBSCRIBED AND SWORN TO before me, a Notary	Public, this 12	day of <u>Da</u>	cember:	20_16)
By: James Pressley		A WELL	OFFICIA		
Notary Public Melissa Ann Clark			MELISSA A Notary Public S MARICOPA	State of Arizo	ona /
My Commission Expires Hay 31 2020		Im	My Comm, Expire	es May 31, 2	020
Bureau of Land Management Arizona State Office www.blm.gov/az	No. of Claims: Check No.: Receipt No.: For BLM Use Only	Init		N When the second	

	ecorded Retur ressley	n Document to:				
	V. Seldon Ln.					
Peoria,	AZ 85345					
	eck here is this	s is a change of address.				
		dep@aol.com				
AFFIDA	VIT OF PERF	ORMANCE OF ANNUAL W	VORK			ED
1 State	of Arizona, Co	unty ofYavapai	00:	BLM	PHOENIX, ARIZONA	2016 O
	2. I (Name)Jim Pressley				=	m N20
3. Reside at (Address) 8803 W. Seldon Ln.			Stamp	, A	ECEIV STATE	
o. reside	at (Address)	COCO VV. OCIGOTI ETT.			RIZ	D OE
City Pe					/NO	FFIC
	Zip 85345	,	aricopa			m œ
Correct a	001 pertaining ccording to the	and that all of the facts set to the filing of false, fictitious best of my knowledge, infoddress (If not shown in Item	is, or fraudulent stateme ormation and belief.	ect to the provision	ns and nen	alties of 18
5. That I a	am personally of the owner(s	acquainted with the mining) of said claim(s). Said cont _ (optional) Mining District;	tiguous group of claims,	listed on this docur	e made by ment, are s	and at the ituated in the
Line No.	AMC NUMBER	CLAIM/SITE NAME	COUNTY RECORDE DATA (If available)	ER TWP	RNG	SEC
1	413461	CW'S Place	B4860 P952 02/09/2012	10N	5W	25
2						
3						
4		4				
5						
6						

				BLM Date Stamp		PHOENIX, ARIZONA	2016 DEC 12 A 11: 01	RECEIVED BLM AZ STATE OFFIC
7							- ∞-	
8								
9								
10								
7. That	guous group of the following pure follott, Robe	upon one or more of a contig f claims for the benefit of all, r persons were employed to pe rt Allison, Dennis Broderick, improvements performed wer	not including the erform the work a , Doug Teutch, (location work nd improvem George Franç	ents describ gos, Mike T	oed herein: omlin.	Jim F	Pressley
9. Date	d: D/11/16	2 Signature:	a Dul	u				-
SUBSC	RIBED AND	SWORN TO before me, a No	tary Public, this _	12	day of Dec	comber 2	20 14	2
Ву:	James	Pressley	a e			OFFICIAL S	EAL.	1
Notary	Public	elissa Ann Cla	rk		Marie & N	ELISSA ANN otary Public State MARICOPA CO	of Arizona	
My Con	nmission Expir	es May 31 20	<u>ao</u>		10 3000 11	Comm. Expires M		0
Arizona	of Land Mana a State Office m.gov/az	agement	Check No	aims: D.: No.: Use Only	Init			

	ecorded Retui	rn Document to:				
8803 V	V. Seldon Ln.					
Peoria,	AZ 85345					
☐ Che	eck here is this	s is a change of address.				
Telephor	ne: 602-882-	8473				
E-mail a	ddress: japo	dep@aol.com				
AFFIDA\	/IT OF PERF	ORMANCE OF ANNUAL V	VORK	5	7);	7
					≓HOENIX. ARIZONA	70L M
1. State o		unty of <u>Yavapai</u>	A CONTROL OF THE CONT	BLM	<u></u>	AZ S
2. I (Nam	e) <u>Jim Pre</u>	essley		Date Stamp	<u>></u>	STA 12
3. Reside	at (Address)	8803 W. Seldon Ln.			AR	る語を
					Z0	
City Pe	oria	County Ma	aricopa		N A	000
. Owner	s name and a	to the filing of false, fictition be best of my knowledge, information of the distribution of the filing of the fi	ormation and belief. ns 1-3 above). claim(s). The work and implications group of claims, list	provements were ted on this docur	e made hy	and at the
	4140				T	
Line No.	AMC NUMBER	CLAIM/SITE NAME	COUNTY RECORDER DATA (If available)	TWP	RNG	SEC
1	413462	Indian Creek	B4860 P952 02/09/2012	10N	5W	25
2						
3						
4						
5						
6						

	F**				
	BLM Date Stamp	JE NIX	ELM AZ STATE DE		
7		A	FICE		
8					
9					
10			_		
6. That between the dates starting at 12 o'clock noon of September 1, 20 16 at least \$ 200 dollar upon said claim(s) or upon one or more of a contiguous a contiguous group of claims for the benefit of all, not in 7. That the following persons were employed to perform Glenn Mellott, Robert Allison, Dennis Broderick, Dou 8. That the work and improvements performed were:	ars worth of work and improves group of claims for the bench cluding the location work. In the work and improvement ug Teutch, George Frangos	ements were done a efit of all, wholly or p s described herein: _ s, Mike Tomlin.	and performed partly outside of Jim Pressley		
9. Dated:////////////////////////////////////					
9. Dated: Signature: SUBSCRIBED AND SWORN TO before me, a Notary I	Public this 12				
By: James Pressley	rublic, triis <u>100</u> da	y of <u>Derember 2</u> OFFICIAL	L SEAL		
Notary Public Letissa Ann Clark Notary Public State of Arizona MARICOPA COUNTY					
My Commission Expires May 31 2020	3	My Comm. Expire	s May 31, 2020		
Bureau of Land Management Arizona State Office www.blm.gov/az	No. of Claims: Check No.: Receipt No.: For BLM Use Only	Init			
	· ·		1		

United States Department of the Interior Bureau of Land Management

Receipt

DIV OF LANDS, MINRLS & ENERGY ONE N CENTRAL AVE PHOENIX, AZ 85004 -4427

No:

3720251

Phone: 602-417-9200

JAMES A PRESSLEY 8803 W SELDON LN

Date of Transaction: 12/12/2016

PEORIA, AZ 85345 US

Transaction #: 3825337

_

LINE #	QTY	DESCRIPTION	REMARKS	UNIT PRICE	TOTAL	
1	1.00	LOCATABLE MINERALS / MINING CLAIMS- NOT NEW-UNADJUD,ONE AUTH NO. ONLY / MINING CLAIM MONEY RECEIVED CASES: AMC389633/\$60.00	POL 2016/4	- n/a -	60.00	
	TOTAL: \$60.00					

	PAYMENT INFORMATION						
NOTE: It	ems will appear on o	credit card statement as "Bureau of Land	Mgmt CO".				
1	AMOUNT:	60.00	POSTMARKED: N/A				
	TYPE:	CREDIT CARD	RECEIVED: 12/12/2016				
		PRESSLEY, JAMES A 8803 W SELDON LN PEORIA AZ 85345 US					
		XXXXXXXXXX4008	AUTH CODE: 126924				
	NAME ON CARD:	JAMES A PRESSLEY					
	EXPIRES:	04/2020					
	SIGNATURE:						

REMARKS

This receipt was generated by the automated BLM Collections and Billing System and is a paper representation of a portion of the official electronic record contained therein.

Form 3830-2 (October 2013)

UT. STATES DEPARTMENT OF THE INTERIOR BUREAU OF LAND MANAGEMENT



389433 399772 43791**5** 413461

FORM APPROVED OMB NO. 1004-0114 Expires: October 31, 2016

(Zip Code)

(State)

MAINTENANCE FEE WAIVER CERTIFICATION

SEE INSTRUCTIONS ON PAGE 2

1. This small miner waiver is filed for the assessment year beginning on September 1, 2016 and ending on September 1, 2017

2. The undersigned and all related parties owned ten or fewer mining claims, mill, or tunnel sites located and maintained on Federal lands in the United States of America on September 1, 2016.

3. The undersigned have performed the assessment work required by law for each mining claim listed prior to filing this waiver and understand that by filing this form, the undersigned must file an affidavit of assessment work with the Bureau of Land Management (BLM) by the December 30th following the filing of this waiver.

4. The undersigned understand that if the assessment work obligation has not yet come due under 30 U.S.C. 28 (for those claims in their first assessment year only), a notice of intent to hold reciting this condition must be recorded by the December 30th following the filing of this waiver.

5. The undersigned understand that mill and tunnel sites may also be listed on this waiver and be waived from payment of the maintenance fee, and that a notice of intent to hold for these sites is required to be filed with the BLM by the December 30th following the filing of this waiver.

6. The undersigned understand and acknowledge that pursuant to 43 U.S.C. 1212 and 18 U.S.C. 1001, the filing or recording of a false, fictitious, or fraudulent document with the BLM may result in a fine of up to \$250,000, a prison term not to exceed five years, or both.

7. The mining claims, mill or tunnel sites for which this waiver from payment of	f the maintenance fees is req	uested are:		
CLAIM OR SITE NAME		BLM RECORDAT	ΓΙΟΝ SERIA	L NUMBER
1. BC GOLD #3		AMC 389633		V
2. BC GOLD #5		AMC 399772		
3. BC GOLD #6		AMC 399773		
4. CW'S PLACE		AMC 413461		
5. INDIAN CREEK		AMC 413462		
6. MISSING LINK		AMC 436647		
7. NUGGETHUNTING #1		AMC 437916		
8. NUGGETHUNTING #2		AMC 437917		
9.				
10.				
The owner(s) (claimants) of the above mining claims and sites are: JIM PRESSLEY (Owner's Name - Please Print) 8803 W. SELDON LN. (Owner's Mailing Address)	PEORIA (City)	(Owner's Signa	AZ (State)	85345 (Zip Code)
ROBERT ALLISON		Kat (Misor)
(Owner's Name - Please Print)		(Owner's Signa	ature)	
15129 W. ROY ROGERS ROAD	SURPRISE		_AZ	85387
(Owner's Mailing Address) DENNIS BRODERICK	(City	Bnodni	(State)	(Zip Code)
(Owner's Name - Please Print)	1	(Owner's Signa		
	NIOBHOENIX		AZ	85029
GLENN MELLOTT	A'II	neltwt	(State)	(Zip Code)
PO. BOX 1503 (Owner's Name - Please Print) 301410 31VIS	S Z W W T8 / BLACK CANY	(Owner's Signation CITY	AZ	85324

Continued on page 2)

	orded Return Pressley	Document to.				L	113461
8803	W. Seodon					3	95867
Peor	ia, AZ. 8534	10				3	99778
	k here is this i : 602-882	s a change of address. 2-8473				3	89633
		ep@aol.com					
AFFIDAV	T OF PERFO	RMANCE OF ANNUAL W	ORK				•
1. State of	f Arizona, Cou	nty ofYavapai	ss:	BLM	_)30 SIN	3
2. I (Name	e)Jim P	ressley		Date Stamp	100		72 S
3. Reside	at (Address) _	8803 W. Seldon Ln.	-		rnoenia. Az	Ib A	TATE O
City Pe	oria	County Ma	aricopa	2		7 ≡: 33	FFICE
eighteen y U.S.C. 10 correct ac	01 pertaining cording to the	being duly sworn, de and that all of the facts set to to the filing of false, fictition best of my knowledge, info ddress (If not shown in Iten	is, or fraudulent stateme ormation and belief.	bject to the	provision	is and pena	alties of 18
5. That I a	am personally of the owner(s	acquainted with the mining) of said claim(s). Said con	claim(s). The work and tiguous group of claims	l improven , listed on	nents were this docum	e made by a ment, are si	and at the tuated in the
		_ (optional) Mining District	; Yavapai		_ County,	Arizona.	
Line No.	AMC NUMBER	CLAIM/SITE NAME	COUNTY RECORD DATA (If available)	ER	TWP	RNG	SEC
1	413461	CW's Place	B4860 P952 02/09/2012		10N	5W	25
2							
3							
4	9	***					
				-			
5							
6		1					



						BLM Date Stamp		PHOENIX, AZ	2015 DEC 16 A 11: 33	B.L.M. AZ STATE OFFICE	
7	7								×		
8	3										
5	}									,	
1	0				` .	14.544 Vir. 11.11, 17.11, 17.11, 17.11					
7. T	That lenr	the following p	persons were	employed to pe Dennis Brode	not including the learn or the work and rick, Paul Fortoner: Record Tender of the learn of the	od improvemon, Mike To	ents descrit omlin				
 9. C	Date	d:/2/15/15	Signature	· Class	nhala			5			
SU: 3y: Not	BSC 	RIBED AND	SWORN TO		tary Public, this _	75	No.	tary Publ Maricopa	SALCIDO ic - Arizon a County res Jul 6,	na 🕽	-,
Ari:	zona	of Land Man a State Office m.gov/az	agement		No. of Cla Check No Receipt N For BLM U	:: <u>CC</u> o.: <u>34</u>	x \$ x \$ Init	10 = (00 - MM		

8803 W. Seodor Peoria, AZ. 8534						
Peoria, Az. 053						
	s a change of address.					
Telephone: 602-882 E-mail address: japde						
E-mail address. <u>japat</u>	эр шаспост					
AFFIDAVIT OF PERFO	RMANCE OF ANNUAL WO	PRK			<u> </u>	
State of Arizona, Cou	_{ntv of} Yavapai	66:	DIM		PHOENIX, AZ	M. AZ
lima D	ressley	ss:	BLM Date		= =	STA
			Stamp		× >	rim G
3. Reside at (Address) _	8803 W. Seldon Ln.				••	E E
_{City} Peoria	O Mai	ricopa			Ξ	m
City Peoria	CountyMai	псора	L			
U.S.C. 1001 pertaining t	to the filing of false, fictitious	or fraudulant atatama	nto with the			
4. Owner's name and ad	best of my knowledge, infor ddress (If not shown in Items	mation and belief. s 1-3 above)				true and
4. Owner's name and action of the second se	best of my knowledge, infor	mation and belief. s 1-3 above) claim(s). The work and	improveme	ents were	e made by a	true and
4. Owner's name and action of the second se	best of my knowledge, inforddress (If not shown in Items acquainted with the mining of	mation and belief. s 1-3 above) claim(s). The work and	improveme	ents were	e made by a	true and
5. That I am personally expense of the owner(s	best of my knowledge, inforddress (If not shown in Items acquainted with the mining of of said claim(s). Said contig	mation and belief. s 1-3 above). claim(s). The work and guous group of claims,	improveme listed on th	ents were	e made by a nent, are si	true and
5. That I am personally expense of the owner(s	best of my knowledge, inforddress (If not shown in Items acquainted with the mining of of said claim(s). Said contig (optional) Mining District;	mation and belief. s 1-3 above). claim(s). The work and guous group of claims, Yavapai COUNTY RECORDS	improveme listed on th	ents were is docun County,	e made by a nent, are si Arizona.	and at the tuated in the
5. That I am personally expense of the owner(s) Line No. AMC NUMBER 413462	best of my knowledge, inforddress (If not shown in Items acquainted with the mining of of said claim(s). Said contig (optional) Mining District;	claim(s). The work and guous group of claims, Yavapai COUNTY RECORDS DATA (If available) B4860 P952	improveme listed on th	ents were is docum	e made by a nent, are si Arizona.	and at the tuated in the
4. Owner's name and action of the owner (see the owner (see the owner). Line No. AMC NUMBER 413462	best of my knowledge, inforddress (If not shown in Items acquainted with the mining of of said claim(s). Said contig (optional) Mining District;	claim(s). The work and guous group of claims, Yavapai COUNTY RECORDS DATA (If available) B4860 P952	improveme listed on th	ents were is docum	e made by a nent, are si Arizona.	and at the tuated in the
4. Owner's name and action of the series of the owner(s) and the series of the	best of my knowledge, inforddress (If not shown in Items acquainted with the mining of of said claim(s). Said contig (optional) Mining District;	claim(s). The work and guous group of claims, Yavapai COUNTY RECORDS DATA (If available) B4860 P952	improveme listed on th	ents were is docum	e made by a nent, are si Arizona.	and at the tuated in the
4. Owner's name and acceptance of the owner(s) Line No. AMC NUMBER 413462	best of my knowledge, inforddress (If not shown in Items acquainted with the mining of of said claim(s). Said contig (optional) Mining District;	claim(s). The work and guous group of claims, Yavapai COUNTY RECORDS DATA (If available) B4860 P952	improveme listed on th	ents were is docum	e made by a nent, are si Arizona.	and at the tuated in the SEC

When Recorded Return Document

	· · · · · · · · · · · · · · · · · · ·		-
	BLM Date Stamp	PHOENIX, AZ	2015 DEC 16 A II: 33
7			
8			
9			
10			
upon said claim(s) or upon one or more of a contiguous a contiguous group of claims for the benefit of all, not in 7. That the following persons were employed to perform Glenn Mellott, Rob Allison, Dennis Broderick, 8. That the work and improvements performed were:	cluding the location work. the work and improvement Paul Forton, Mike Tor	nefit of all, wholly nts described here mlin	or partly outside of in: <u>Jim Pressl</u> ey
	Λ		
9. Dated: <u>4/6//5</u> Signature:	rely		
SUBSCRIBED AND SWORN TO before me a Notary F	Public, thisd	lay of <u>All Im</u>	ble_15
By: James A Presso	Jy J	THE VANE	OCIO IAS ASS
Notary Public		Notary i	SSA SALCIDO Public - Arizona copa County
My Commission Expires) 1 9 0018		My Cornm.	Expires Jul 6, 2018
	No. of Claims:	x \$10 =	
Bureau of Land Management Arizona State Office	Check No.:		
www.blm.gov/az	Receipt No.:	-	2
	For BLM Use Only		

A.F
- co 🖫
G 69
#FFICE
iń
, more than nalties of 18 e true and
nalties of 18
nalties of 18 re true and
nalties of 18 re true and
alties of 18 re true and and at the situated in the
and at the situated in the
and at the situated in the
and at the situated in the

		BLM Date Stamp	ř	PHOENIX 47	NEGRIVED LM. AZ STATE GFFICE
7					
8				u	
9		W.			
10					
a contiguous group of claims for the benefit of the benefit of the benefit of the following persons were employed Glenn Mellott, Rob Allison, Dennis B. That the work and improvements performed.	d to perform the work a	nd improveme Ilin	ents described		
9. Dated: <u>/ 3/15/15</u> Signature:	malle	ly			•
SUBSCRIBED AND SWORN TO before me	, a Notary Public, this/	15	day off U	nb/8	15
By: AMIS A. DI	essley				
Notary Public / / / / /	do		Sur Tree	VANESS. Notary Put	A SALCIDO Dlic - Arizona
My Commission Expires	<i>y</i>			Maricon	oa County bires Jul 6, 2018
	No. of Cl	aims:	x \$10	=	
Bureau of Land Management Arizona State Office	1		Init		
www.blm.gov/az	Receipt N				
	For BLM	Use Only			

8803 W. Seodo Peoria, AZ. 85					
Peoria, AZ. 65	343				
☐ Check here is this Telephone: 602-88	s is a change of address.				
E-mail address: japo					
AFFIDAVIT OF PERF	ORMANCE OF ANNUAL W	ORK			E15
State of Arizona, Co	ounty ofYavapai	ss:	BLM	HOE PE	
2. I (Name) Jim	Pressley	***************************************	Date Stamp	₹ -	Z
3. Reside at (Address)	8803 W. Seldon Ln.			••	SFFICE
City Peoria	County Ma	aricopa		ដូ	M
U.S.C. 1001 pertaining correct according to the 4. Owner's name and a 5. That I am personally	and that all of the facts set for to the filing of false, fictitiouse best of my knowledge, informaddress (If not shown in Items) acquainted with the mining	s, or fraudulent statement ormation and belief. ns 1-3 above) claim(s). The work and i	mts with the United	d States, are	e true and
expense of the owner(s) of said claim(s). Said cont (optional) Mining District;			ıment, are si /, Arizona.	tuated in th
Line AMC NUMBER	CLAIM/SITE NAME	COUNTY RECORDE DATA (If available)	R TWP	RNG	SEC
1 389633	BC Gold #3	B4584 P355 03/28/2008	9N	2E	21
2 399773	BC Gold #6	B4730 P4 03/19/2010	9N	2E	21
3					
4					
5					
6					

When Recorded Return Document ...

			BLM Date Stamp		2015 DEC 16 A 11: 33	RESEIVES
7						
8	, -					· ·
9	al .	4				
10			=		-	
	Allison, Dennis Broderic			gravel sa	ampling, d	lebris remo
		1. 11				
. Dated: <u>//5//5</u>	Signature: ////	Ill Un	4		0, 1	04 (
	ORN TO before me, a Notar A DY よ S J よく	y Public, this _	13_	day of <u>A</u>	umb 1	<u> </u>
Notary Public/	16/16	,	Contract Con	STEEL STATE OF THE PARTY OF THE	VANES	SSA SALCIDO
My Commission Expires	7/6/18		***************************************		Mario My Comm. I	Public - Arizon a copa County Expires Jul 6, 201
		No. of Cla	aims:	x S		
Bureau of Land Manage Arizona State Office	ement	1	.:			
www.blm.gov/az		1	o.:			
×		For BLM U	Jse Only			

United States Department of the Interior Bureau of Land Management

Receipt

LANDS/RECREATION & PLANNING ONE N CENTRAL AVE PHOENIX, AZ 85004 -2203 Phone: 602-417-9200

No:

3455407

Transaction #: 3555010
Date of Transaction: 12/16/2015

CUSTOMER:

JAMES A PRESSLEY
8803 W SELDON LN
PEORIA,AZ 85345 US

LINE #	QTY	DESCRIPTION	REMARKS	UNIT PRICE	TOTAL	
1	1.00	LOCATABLE MINERALS / MINING CLAIMS- NOT NEW-UNADJUD,ONE AUTH NO. ONLY / MINING CLAIM MONEY RECEIVED CASES: AMC413461/\$60.00	POL 2015/6	- n/a -	60.00	
TOTAL:						

	PAYMENT INFORMATION								
NOTE: It	NOTE: Items will appear on credit card statement as "Bureau of Land Mgmt CO".								
1	AMOUNT:	60.00	POSTMARKED:	N/A					
	TYPE:	CREDIT CARD	RECEIVED:	12/16/2015					
	1	PRESSLEY, JAMES A 8803 W SELDON LN PEORIA AZ 85345 US							
		XXXXXXXXXXX4008	AUTH CODE:	188633					
	NAME ON CARD:	JAMES A PRESSLEY							
	EXPIRES:	04/2020							
	SIGNATURE:								

REMARKS	

This receipt was generated by the automated BLM Collections and Billing System and is a paper representation of a portion of the official electronic record contained therein.

Form 3830-2 (October 2013)

U D STATES DEPARTMENT OF THE INTERIOR BUREAU OF LAND MANAGEMENT



JMC)

Amc 389633 395867 399772

FORM APPROVED **4/346/** OMB NO. 1004-0114

Expires: October 31, 2016

MAINTENANCE FEE WAIVER CERTIFICATION

SEE INSTRUCTIONS ON PAGE 2

1.	This small mi	iner waiv	er is	filed	for the	assessment	year	beginning	on Se	ptember 1	, 2015	an	d ending	g on	September	1, 2016	
					60	190	500										

- 2. The undersigned and all related parties owned ten or fewer mining claims, mill, or tunnel sites located and maintained on Federal lands in the United States of America on September 1, 2015.
- 3. The undersigned have performed the assessment work required by law for each mining claim listed prior to filing this waiver and understand that by filing this form, the undersigned must file an affidavit of assessment work with the Bureau of Land Management (BLM) by the December 30th following the filing of this waiver.
- 4. The undersigned understand that if the assessment work obligation has not yet come due under 30 U.S.C. 28 (for those claims in their first assessment year only), a notice of intent to hold reciting this condition must be recorded by the December 30th following the filing of this waiver.
- 5. The undersigned understand that mill and tunnel sites may also be listed on this waiver and be waived from payment of the maintenance fee, and that a notice of intent to hold for these sites is required to be filed with the BLM by the December 30th following the filing of this waiver.
- 6. The undersigned understand and acknowledge that pursuant to 43 U.S.C. 1212 and 18 U.S.C. 1001, the filing or recording of a false, fictitious, or fraudulent document with the BLM may result in a fine of up to \$250,000, a prison term not to exceed five years, or both.

f the maintenance fees is requested are:		
BLM RECOR	DATION SERIA	L NUMBER
AMC 389633		V
AMC 399772		
AMC 399773		
AMC 413461		
✓ AMC 413462		
v .	-0 2	della
	E 6	170 0
	0 7	
	70 1	TV nm
0 8 2015	IO: 45	7
(Owner's	Signature)	
PEORIA	AZ	85345
(City)	(State)	(Zip Code)
four (Masily	
SURPRISE	AZ	85387
(City)	(State)	(Zip Code)
Demis Product	'c	
		v
PHOENIX	AZ	85029
	(State)	(Zip Code)
a Mellall		
		05004
		85324
(City)	(State)	(Zip Code)
	AMC 389633 AMC 399772 AMC 399773 AMC 413461 AMC 413462 O 8 2015 PEORIA (City) Cowner's SURPRISE (City) Cowner's PHOENIX (City) AMC 4013462 (Owner's Cowner's AMC 4013462 (Owner's AMC 4013461 (Owner's AMC 4013462	BLM RECORDATION SERIA AMC 389633 AMC 399772 AMC 413461 AMC 413462 AMC 413462 BLACK CANYON CITY AMC 399773 AMC 413461 AMC 413462 AMC 413462 AZ (Owner's Signature) (Owner's Signature)

RECEIVED
BLM AZ STATE OFFICE

2015 AUG 19 A 10: 45

PHOENIX. ARIZONA

UNITED STATES DEPARTMENT OF THE INTERIOR BUREAU OF LAND MANAGEMENT

MC NATIONWIDE CLAIMANT LISTING September 09, 2015

	AZ	National	
Cust	CLAIMANT	Total	
ALLISON ROBERT			
15129 W ROY ROGERS RD			
SURPRISE, AZ 85387-6758	6	6	
BRODERICK DENNIS			
13139 N 21ST AVE		8	
PHOENIX, AZ 85029-1608	6	6	
MELLOTT GLENN			
PO BOX 1503			
BLACK CANYON CITY, AZ 85324-1503	6	6	
PRESSLEY JIM			
8803 W SELDON LN			
PEORIA, AZ 85345-2518	6	6	

PB Your

Form 3830-2 (October 2013)

U ED STATES DEPARTMENT OF THE INTERIOR BUREAU OF LAND MANAGEMENT



FORM

FORM APPROVED

OMB NO. 1004-0114 Expires: October 31, 2016

MAINTENANCE FEE WAIVER CERTIFICATION

SEE INSTRUCTIONS ON PAGE 2

- 1. This small miner waiver is filed for the assessment year beginning on September 1, 2015 and ending on September 1, 2016
- 2. The undersigned and all related parties owned ten or fewer mining claims, mill, or tunnel sites located and maintained on Federal lands in the United States of America on September 1, 2015
- 3. The undersigned have performed the assessment work required by law for each mining claim listed prior to filing this waiver and understand that by filing this form, the undersigned must file an affidavit of assessment work with the Bureau of Land Management (BLM) by the December 30th following the filing of this waiver.
- 4. The undersigned understand that if the assessment work obligation has not yet come due under 30 U.S.C. 28 (for those claims in their first assessment year only), a notice of intent to hold reciting this condition must be recorded by the December 30th following the filing of this waiver.
- 5. The undersigned understand that mill and tunnel sites may also be listed on this waiver and be waived from payment of the maintenance fee, and that a notice of intent to hold for these sites is required to be filed with the BLM by the December 30th following the filing of this waiver.
- 6. The undersigned understand and acknowledge that pursuant to 43 U.S.C. 1212 and 18 U.S.C. 1001, the filing or recording of a false, fictitious, or fraudulent document with the BLM may result in a fine of up to \$250,000, a prison term not to exceed five years, or both.
- 7. The mining claims, mill or tunnel sites for which this waiver from payment of the maintenance fees is requested are:

CLAIM OR SITE NAME	BLM RECORDATION SERIAL NUMBER				
1. BC GOLD #4		V	AMC 395867		/
2.					
3.				7015	
4.					D D
5.			*	Z 5	RE Z S
6.				. ,	AE
7.				R D	E M
8.		2.1		A IO:	<u> </u>
9.				> £	
10.					
The owner(s) (claimants) of the above mining claims and sites a ENTI	ERED	SEP 0 8 2015		•	
JIM PRESSLEY	Py	HELK C	Into	2//1	
(Owner's Name - Please Print) 8803 W. SELDON LN.	hn (PEORIA	Owner's S	ignature) AZ	85345
(Owner's Mailing Address)		((City)	(State)	(Zip Code)
ROBERT ALLISON	V		Roll O	Clin	
(Owner's Name - Please Print)			(Owner's S		
15129 W. ROY ROGERS ROAD		SURPRISE		AZ	85387
(Owner's Mailing Address)		(0	City)	(State)	(Zip Code)
DENNIS BRODERICK		Denis			
(Owner's Name - Please Print) 13139 N. 21ST AVENUE		PHOENIX	(Owner's S	ignature) AZ	85029
(Owner's Mailing Address)		(City)	(State)	(Zip Code)
GLENN MELLOTT		q"	millet	<i>t</i>	, , , , , , , , , , , , , , , , , , ,
(Owner's Name - Please Print)			(Owner's S		
PO BOX 1503		BLACK CANY	ON CITY	AZ	85324
(Owner's Mailing Address)		(1	City)	(State)	(Zip Code)
(Continued on page 2)					

RECEIVED BLM AZ STATE OFFICE

2015 AUG 19 A 10: 45

PHOENIX, ARIZONA

1 7 W 11 8

•		12		
DEANNA PRESSLEY		Cff Jumy		
(Owner's Name - Please Print)	and the second s	(Owner's	Signature)	
8803 W. SELDON LN.		PEORIA	AZ	85345
(Owner's Mailing Address)		(City)	(State)	(Zip Code)
×			9	
DAWN ALLISON	J	100ison		
(Owner's Name - Please Print)		(Owner's	Signature)	
15129 W. ROY ROGERS ROAD		SURPRISE	AZ	85387
(Owner's Mailing Address)		(City)	(State)	(Zip Code)
TRUDY BRODERICK		Judi Brode	s Signature)	
(Owner's Name - Please Print) 13139 n. 21ST AVENUE		PHOENIX	AZ	85029
(Owner's Mailing Address)		(City)	(State)	(Zip Code)
JOSHUA MELLOTT	\checkmark	Johner Mello	tt	
(Owner's Name - Please Print)		(Owner's	s Signature)	
PO BOX 1503		BLACK CANYON CITY	AZ	85324
1 0 20% 1000				

18 U.S.C. 1001 and 43 U.S.C. 1212 make it a crime for any person knowingly and willfully to make to any department or agency of the United States any false, fictitious or fraudulent statements or representations as to any matter within its jurisdiction.

INSTRUCTIONS

- 1. This certification is made under the provisions of 43 U.S.C. § 1744 and 30 U.S.C. §28-28k and the regulations thereunder (43 CFR Part 3830).
- 2. The claimant(s) must fill in the dates in paragraph 1 for the beginning and ending of the assessment year for which this waiver is sought.
- 3. The claimant(s) must fill in the date in paragraph 2 for the beginning of the assessment year for which this waiver is sought.
- 4. All claim and site names and BLM serial numbers must be listed for the mining claims, mill sites, and tunnel sites for which the waiver is sought.
- 5. All owners of the mining claims, mill sites, and tunnel sites and their addresses must be given.
- 6. This waiver form must be signed by all the claimants or their designated agent, in original form. If an agent is designated, a notarized designation of agent, signed by all of the claimants with proper address given, must be submitted with this waiver.
- 7. This form must be filed no later than September 1st for the upcoming assessment year in the BLM State Office where the mining claims or sites are recorded, or the waiver cannot be granted by the BLM. (Example: To obtain a waiver for the assessment year 2012, which begins on September 1, 2011, you must qualify for and file for a waiver no later than September 1, 2011, in the proper BLM State Office.)
- 8. For all mining claims which require assessment work, you must record an affidavit of labor on or before the December 30th immediately following the filing of this waiver. For all other mining claims or sites waived, you must record a notice of intent to hold on or before the December 30th immediately following the filing of this waiver.
- 9. Mill and tunnel sites may also be listed on this waiver and be waived from payment of the maintenance fee. A notice of intent to hold for these sites is required to be filed by the December 30th following the filing of this waiver.

PHOENIX, ARIZONA

Still AUG 19 A 10: 45

BLM AZ STATE OFFICE

FOR OFFICIAL USE ONLY

UNITED STATES DEPARTMENT OF THE INTERIOR BUREAU OF LAND MANAGEMENT

MC NATIONWIDE CLAIMANT LISTING September 09, 2015

H 318

	AZ	National
Cust	CLAIMANT	Total
ALLISON DAWN 15129 W ROY ROGERS RD SURPRISE, AZ 85387-6758	1	1
ALLISON ROBERT 15129 W ROY ROGERS RD SURPRISE, AZ 85387-6758	6	6
BRODERICK DENNIS 13139 N 21ST AVE PHOENIX, AZ 85029-1608	6	6
BRODERICK TRUDY 13139 N 21ST AVE PHOENIX, AZ 85029-1608	1	1
MELLOTT GLENN PO BOX 1503 BLACK CANYON CITY, AZ 85324-1503	6	6
MELLOTT JOSH PO BOX 1503 BLACK CANYON CITY, AZ 85324-1503	1	1
PRESSLEY DEANNA 8803 W SELDON LN PEORIA, AZ 85345-2518	1	1
PRESSLEY JIM 8803 W SELDON LN PEORIA, AZ 85345-2518	6	6

pB L

Tim Pressley 8803 W · Seldon Un. Peoria, AZ 85345 Check here is this is a change of address. Telephone: 602 882 8473		399772 395867 413461
E-mail address: japdep@AOL.com		
AFFINANT OF REPERPIANCE OF THE STATE OF THE		21
1. State of Arizona, County of Vava pai ss: 2. I (Name)	BLM Date Stamp	RECEIVED M AZ STATE OFFICE ON DEC 17 P 12: 08 HOENIX, ARIZONA
State AZ Zip 85345 being duly sworn, depose and say that I am eighteen years of age, and that all of the facts set forth in this affidavit, sub U.S.C. 1001 pertaining to the filing of false, fictitious, or fraudulent statement correct according to the best of my knowledge, information and belief. 4. Owner's name and address (If not shown in Items 1-3 above).	ject to the provi	United States, more than isions and penalties of 18
5. That I am personally acquainted with the mining claim(s). The work and expense of the owner(s) of said claim(s). Said contiguous group of claims,	improvements listed on this do	were made by and at the ocument, are situated in the

When Recorded Return Docume....:

Bl	ack	Canyon	_ (optio	nal) Mining I	District; _	Yavapai	County,	Arizona.	
	Line No.	AMC NUMBER	CL	AIM/SITE NA	AME	COUNTY RECORDER DATA (If available)	. TWP	RNG	SEC
	1	389633	BC	GOLD	#3	B 4584 P 355 03/28/2008	3 9N	2E	21
	2	399773	ВС	GOLD	#6	B 4730 P/4 03/19/2010	9N	2E	21
	3					, ,			
	4			·····					
	5								
Į	6			12 Fd 5 (14 (14 (14 (14 (14 (14 (14 (14 (14 (14		,			



				BLM Date Stamp		PHOENIX, ARIZON	7014 DEC 1-	RECE	
	Γ					ARIZONA	T 72	IVE OF FILE	
7							<u> </u>	<u> </u>	
8									
9									
10									
6. That between the dates starting at 12 o'clock noon on September 1, 20 13 and ending at 12 o'clock noon on September 1, 20 14 at least \$ 200 dollars worth of work and improvements were done and performed upon said claim(s) or upon one or more of a contiguous group of claims for the benefit of all, wholly or partly outside of a contiguous group of claims for the benefit of all, not including the location work. 7. That the following persons were employed to perform the work and improvements described herein: Tim Pressley, Glenn Mellott, Rob Allison, Denis Broderick, Mile Tomlin 8. That the work and improvements performed were: Roacl repair Soil and gravel Sampling, Glen's removal									
9. Date	/ /	Signature:	myhu	wy					
By:	SUBSCRIBED AND SWORN TO before me, a Notary Public, this 16 TH day of DECEMBER 20 14 By: HARRY A PALMA Notary Public - Arizona Maricopa County My Commission Expires 13 20 2015								
Arizona	of Land Man a State Office m.gov/az	agement		,		,		<u> </u>	

Check here is this is a change of address. Telephone: 1002 882 8473 E-mail address: 1000 P AOL. Com				
1. State of Arizona, County of Javapai ss: 2. I (Name) Jim Pressley 3. Reside at (Address) 8803 W. Seldon Ln.	BLM Date Stamp		PHOENIX, ARIZONA	FFIC
State A2 Zip SSSSSSSSSSSSSSSSSSSSSSSSSSSSSSSSSSS	oject to the ents with the ent	e provisior the United ments were this docur	e made by	alties of 18 e true and
Line No. AMC NUMBER CLAIM/SITE NAME COUNTY RECORDIDATA (If available)	ER	TWP	RNG 2E	SEC
1 395867 BC GOLD # 4 84647 PG- 2 399772 BC GOLD # 5 B 4730 P 3 3	3 - 10	9N	2E	21
5				
6	l		Form: MC	CF108

Revised July 2014 Page 1 of 2

When Recorded Return Document

				BLM Date Stamp		PHOEMIX, ARIZONA	2014 DEC 17 P12:08	RECEIVED	
7									
8						ē			
9									
10									
6. That between the dates starting at 12 o'clock noon on September 1, 20 3 and ending at 12 o'clock noon on September 1, 20 4 at least \$ 300 dollars worth of work and improvements were done and performed upon said claim(s) or upon one or more of a contiguous group of claims for the benefit of all, wholly or partly outside of a contiguous group of claims for the benefit of all, not including the location work. 7. That the following persons were employed to perform the work and improvements described herein: Tim Pressley Glenn Mellott Roballison, Denis broderick Hike Tomlin 8. That the work and improvements performed were: Rocal repair soil and gravel Sampling debris removal.									
		SWORN TO before me, a No	otary Public, this	1674	day of 1/20	EMBE	<u>K</u> 20	14	
By: Notary	Public Expir	es 120/2019		101	Notai	ARRY A F ry Public aricopa (i. Expires	- Arizor County	•	
Bureau Arizona	of Land Man a State Office m.gov/az	agement	Check No.	ims: 2 :: CC o.:	Init		20, G	00	

	Jim 880 PEC		ELDON LN. - 85345						
	lephor	eck here is this ne: <u>602</u>	is a change of address. 8828473 Odep@ AOL.com						
			DRMANCE OF ANNUAL W	ORK ss:	N.		N30H2		-
2.	(Nam	of Arizona, Coo ne) e at (Address)	Press ley	BLM Date Stamp		NIX. ARIZ	STATE OFFI		
Sta eig U.S	hteen S.C. 10 rect ac	years of age, and the coording to the coording to the	County Ma being duly sworn, de and that all of the facts set fo to the filing of false, fictitious best of my knowledge, info ddress (If not shown in Item	pose and say that I am orth in this affidavit, sub s, or fraudulent stateme rmation and belief.	ject to the	e provision	s and pena	Ities of 18	
5. Texp	Γhat I a pense α	am personally of the owner(s	acquainted with the mining of said claim(s). Said conti	claim(s). The work and guous group of claims,	improven listed on	nents were this docum	nent, are sit	and at the tuated in th	е
	Line No.	AMC NUMBER	CLAIM/SITE NAME	COUNTY RECORDE DATA (If available)	R	TWP	RNG	SEC	
	1	413461	Cw's Place	84860 P95		101	5W	25	
	3								
	4								
		19		1				1	

When Recorded Return Docume....o:

6



				BLM Date Stamp		PHOENIX, ARIZONA	2814 DEC 17 P12:08	RECEIVED AZ STATE OFFICE	
7									
8									
9									
10									
Septem upon sa a contigo 7. That Imm 8. That	nber 1, 20 14 aid claim(s) or guous group of the following p	dates starting at 12 o'clock not at least \$ 200 upon one or more of a contigor of claims for the benefit of all, persons were employed to persons were employed to person to melloth, kolumn melloth,	dollars worth of we guous group of clair not including the loserform the work and Allison . It was a care: Road (4)	ork and improms for the bocation work dimprovements Buris B	rovements venefit of all, ents describ	were d wholly bed he	one ar y or pa rein: _	nd performe artly outside	of
9. Date	d:/ <i>}/16/1</i>	2/ Signature:	Pin /a	lly					_
SUBSC	RIBED AND	SWORN TO before me, a No	/ otary Public, this _/	16TH	day of <u>Jec</u>	EMBE	<u>R</u> 20	14	
Ву:	JIM A.	PRESSLEY		(IL)	E CONTRACTOR OF THE PARTY OF TH	HARRY	A PALM	A	
Notary	Public					tary Pub Maricop	a Count	y	
My Con	nmission Expir	res 03/20/2015	5		My Com	ım. Expir	res Mar	20, 2015	
Arizona	of Land Man a State Office m.gov/az	agement		.: <u> </u>	Init	10 = <u>4</u>	1000 m	<u>\$2</u>	

Pe □ Cho Telepho	03 W . 3 0(19 A 3 eck here is this ne: 602 8	SUID ON UN. Z 85345 is a change of address. 882 8473)				
1. State 2. I (Nar	of Arizona, Coo	unty of Yava pai	ss:	BLM Date Stamp		ZOIN DEC 17 P 12: 0	RECE!
City P	loria	County May	ricopa	- ci4i		0	VED OFFICE
eighteer U.S.C. 1 correct a	n years of age, and of age, are age, and of age, are age, and of age, and of age, are age, are age, and of age, are age,	being duly sworn, depart and that all of the facts set for to the filing of false, fictitious best of my knowledge, inforddress (If not shown in Items	rth in this affidavit, subj , or fraudulent stateme mation and belief.	ject to the	provision	s and pena	Ities of 18
		acquainted with the mining c) of said claim(s). Said contig (optional) Mining District;				nent, are sit	
Line No.	AMC NUMBER	CLAIM/SITE NAME	COUNTY RECORDE DATA (If available)	R	TWP	RNG	SEC
1	413462	Indian Creek	8 4860 P95 02/09/20		ION	5W	25
3							
4							

When Recorded Return Docume ::

5

6



				BLM Date Stamp		HOENIX, ARIZONA	2014 DEC 17 P12: 08	RECEIVED
7								
8								
9								
10								
a contigonal contigonal continuation of the continuation of the continuation of the continuation of the contigonal continuation of the continuatio	guous group of the following p Pressley	upon one or more of a contig f claims for the benefit of all, r persons were employed to pe Glenn Mellott, improvements performed wer debris remove	not including the l rform the work ar Rob Allison e: Road re	ocation work nd improvem n, Donis	ents describ Brederio	oed hereir	i: l'ike	
9. Date	d:/2/16/14	Signature:	my	ly				
SUBSC		SWORN TO before me, a Not	tary Public, this _	16111	day of DE	CEMBER	'20 <u>/</u>	14
By: Notary		PRESILEY			1.5.1	HARRY A PA ary Public -		7
_	nmission Expir	es 03/20/2015)		3/:./	Maricopa Co m. Expires M	,	015
Arizona	ı of Land Man a State Office m.gov/az	agement		o.:C fo.:		10 =		_

United States Department of the Interior Bureau of Land Management

LANDS/RECREATION & PLANNING ONE N CENTRAL AVE PHOENIX, AZ 85004 -2203 Phone: 602-417-9200



Receipt

3192261

Transaction #: 3285615

Date of Transaction: 12/17/2014

CUSTOMER:

JAMES PRESSLEY JR 8803 W SELDON LN

PEORIA,AZ 85345-2518 US

LINE #	QTY	DESCRIPTION	REMARKS	UNIT PRICE	TOTAL	
1	1.00	LOCATABLE MINERALS / MINING CLAIMS- NOT NEW-UNADJUD,ONE AUTH NO. ONLY / MINING CLAIM MONEY RECEIVED CASES: AMC389633/\$60.00	2014 POL (6)	- n/a -	60.00	
TOTAL: \$						

	PAYMENT INFORMATION									
NOTE: It	NOTE: Items will appear on credit card statement as "Bureau of Land Mgmt CO".									
1	AMOUNT:	60.00	POSTMARKED:	N/A						
	TYPE:	CREDIT CARD	RECEIVED:	12/17/2014						
		PRESSLEY JR, JAMES 8803 W SELDON LN PEORIA AZ 85345-2518 US								
	CARD NO:	XXXXXXXXXXXX7455	AUTH CODE:	010714						
	NAME ON CARD:	JAMES A PRESSLEY JR								
	EXPIRES:	02/2016								
	SIGNATURE:									

REMARKS

This receipt was generated by the automated BLM Collections and Billing System and is a paper representation of a portion of the official electronic record contained therein.

Form 3830-2 (October 2013)

DEPARTMENT OF THE INTERIOR

BUREAU OF LAND MANAGEMENT

FORM APPROVED OMB NO. 1004-0114 Expires: October 31, 2016

SEE INSTRUCTIONS ON PAGE 2

MAINTENANCE FEE WAIVER CERTIFICATION

- This small miner waiver is filed for the assessment year beginning on September 1, 2014 and ending on September 1, 2015
- The undersigned and all related parties owned ten or fewer mining claims, mill, or tunnel sites located and maintained on Federal lands in the United States of America on September 1, 2014
- The undersigned have performed the assessment work required by law for each mining claim listed prior to filing this waiver and understand that by filing this form, the undersigned must file an affidavit of assessment work with the Bureau of Land Management (BLM) by the December 30th following the filing of this waiver.
- 4. The undersigned understand that if the assessment work obligation has not yet come due under 30 U.S.C. 28 (for those claims in their first assessment year only), a notice of intent to hold reciting this condition must be recorded by the December 30th following the filing of this waiver.
- The undersigned understand that mill and tunnel sites may also be listed on this waiver and be waived from payment of the maintenance fee, and that a notice of intent to hold for these sites is required to be filed with the BLM by the December 30th following the filing of this waiver.
- The undersigned understand and acknowledge that pursuant to 43 U.S.C. 1212 and 18 U.S.C. 1001, the filing or recording of a false, fictitious, or fraudulent document with the BLM may result in a fine of up to \$250,000, a prison term not to exceed five years, or both.

CLAIM OR SITE NAME			BLM RECORDA	ΓΙΟΝ SERIA	AL NUMBER
BC GOLD #3		,	'AMC 389633		
BC GOLD #5			AMC 399772		
BC GOLD #6			AMC 399773		
· CW'S PLACE			AMC 413461		
INDIAN CREEK			AMC 413462 -	20	
5.			H0		Z.
7.			EN X	AUG	7RE
3.				21	S C C
).			ARI		
0.			20	= 5	
The owner(s) (claimants) of the above mining claims and sites are:			<u> </u>	: 2b	
			1/1		1
JIM PRESSLEY		\leq	my /11	ly	
(Owner's Name - Please Print)	and the second	6	(Owner's Signa		
3803 W. SELDON LANE	-	PEORIA		AZ	85345
(Owner's Mailing Address)		(C	ity)	(State)	(Zip Code)
ROBERT ALLISON			D 4 (11)	Lan	
(Owner's Name - Please Print)			(Owner's Sign:	ature)	
15129 W. ROY ROGERS ROAD		SURPRISE	,	AZ	85387
(Owner's Mailing Address)		(C	Pity)	(State)	(Zip Code)
DENNIS BRODERICK			DB 1	11	
(Owner's Name - Please Print)		Jenn	(Owner's Sign:	Melle	<u> </u>
13139 n. 21ST AVENUE		PHOENIX	(Owner 5 Sign	AZ	85029
(Owner's Mailing Address)		(C	Tity)	(State)	(Zip Code)
GLENN MELLOTT		11	mall H		
	RE	7	(Owner's Sign:	ature)	
PO BOX 1503		BLACK CANY		AZ	85324
(Owner's Mailing Address) SEP 11	2014	(C	Tity)	(State)	(Zip Code)
Continued on page 2) BY:	m				NW 1 9/22

Peoris Check Telephone:	Prosley 3 W. 19 A2 here is this	Seldon Ln. Seldon Ln. 85345 is a change of address. 828473 Idep@aol.com				Am <mark>c.</mark>	389633 399772
		Inty of	DRK ss:	BLM		ZOI3 DEC	BLM AZ
	Jim) 7 00 1		Date	>,	\	ECEI
		3803 W. Seldo	n Ln.	Stamp	noemix, AKIZONA	-	VED TE OFFIC
City Peox	ria	County Ma	ricopa			5	m
eighteen ye U.S.C. 100' correct acco 4. Owner's 5. That I am	ears of age, a 1 pertaining to ording to the name and ac	being duly sworn, der and that all of the facts set for to the filing of false, fictitious best of my knowledge, infor ddress (If not shown in Items	orth in this affidavit, sub s, or fraudulent stateme rmation and belief. s 1-3 above) claim(s). The work and	ject to the ints with the	provisions ne United S	s and pena States, are	alties of 18 true and and and at the
_ 1		of said claim(s). Said conti (optional) Mining District;	× 1	listed on t	this docum _ County, /		tuated in the
Line No.	AMC NUMBER	CLAIM/SITE NAME	COUNTY RECORDE DATA (If available)	R	TWP	RNG	SEC
	89 633	BC GOLD #3		355 .008	9N	2E	21
		BC G020#6	B 4730, P	, ,	NP	2E	21
3			7.77				

5

6

Form: MCF108 Revised Jan. 2006 Page 1 of 2

	BLM Date Stamp	BLM AZ STATE OFFICE 2013 DEC 17 A 11: 15 PHOENIX, ARIZONA
7		
8		
9		
10		
5. That between the dates starting at 12 o'clock noon of September 1, 20 13 at least \$ 200 dollar upon said claim(s) or upon one or more of a contiguous a contiguous group of claims for the benefit of all, not in 7. That the following persons were employed to perform Timpressier Glenn Mellott Role. 3. That the work and improvements performed were: 6. Dated: 1/10/13 Signature: 1/20/14/16/13 Signature: 1/20/14/16/13	ars worth of work and improver some group of claims for the beneficial or the beneficial or the beneficial or the work and improvements of Allison, Denis Brand repair, Son	ments were done and performed fit of all, wholly or partly outside of described herein:
SUBSCRIBED AND SWORN TO before me, a Notary	Public, this day	of <u>December</u> 20 13
Notary Public Kol DNG pox My Commission Expires 83/2015		KELCI MAJOR Notary Public - Arizona Maricopa County My Comm. Expires Aug 3, 2015
Bureau of Land Management Arizona State Office www.az.blm.gov	No. of Claims: Check No.: C Receipt No.: 2932/2 For BLM Use Only	Init

Form: MCF108 Revised Jan. 2006 Page 2 of 2

United States Department of the Interior Bureau of Land Management

Receipt

LANDS/RECREATION & PLANNING ONE N CENTRAL AVE PHOENIX, AZ 85004 -2203 Phone: 602-417-9200

No:

2932123

Transaction #: 3019530

10/1/

Date of Transaction: 12/17/2013

CUSTOMER:

JAMES PRESSLEY JR 8803 W SELDON LN

PEORIA, AZ 85345-2518 US

LINE #	QTY	DESCRIPTION	REMARKS	UNIT PRICE	TOTAL	
1	1.00	LOCATABLE MINERALS / MINING CLAIMS- NOT NEW-UNADJUD,ONE AUTH NO. ONLY / MINING CLAIM MONEY RECEIVED CASES: AMC395867/\$60.00	POL (6) 2013	- n/a -	60.00	
TOTAL: \$						

	PAYMENT INFORMATION									
NOTE: It	NOTE: Items will appear on credit card statement as "Bureau of Land Mgmt CO".									
1	AMOUNT:	60.00	POSTMARKED:	N/A						
	TYPE:	CREDIT CARD	RECEIVED:	12/17/2013						
		PRESSLEY JR, JAMES 8803 W SELDON LN PEORIA AZ 85345-2518 US								
	CARD NO:	XXXXXXXXXXXX7455	AUTH CODE:	071313						
	NAME ON CARD:	JAMES A PRESSLEY JR								
	EXPIRES:	02/2016								
	SIGNATURE:									

REMARKS	

This receipt was generated by the automated BLM Collections and Billing System and is a paper representation of a portion of the official electronic record contained therein.

Form 3830-2 (September 2010)

(Continued on page 2)

IIN STATES DEPARTMEN, OF THE INTERIOR **BUREAU OF LAND MANAGEMENT**

FORM APPROVED 40

OMB NO. 1004-0114 Expires: August 31, 2013

MAINTENANCE FEE WAIVER CERTIFICATION SEE INSTRUCTIONS ON PAGE 2

This	smal	l mir	er w	aiver	is filed	for th	e assessment	year	beginning	on Se	eptember	1, 2	2013	and e	ending	on	Sept	embei	1,	2014	1
-								0												- 1	

2. The undersigned and all related parties owned ten or fewer mining claims, mill, or tunnel sites located and maintained on Federal lands in the United States of America on September 1, 2013

3. The undersigned have performed the assessment work required by law for each mining claim listed prior to filing this waiver and understand that by filing this form, an affidavit of assessment work must be recorded by the December 30th following the filing of this waiver.

4. The undersigned understand that if the assessment work obligation has not yet come due under 30 U.S.C. 28 (for those claims in their first assessment year only), a notice of intent to hold reciting this condition must be recorded by the December 30th following the filing of this waiver.

5. The undersigned understand that mill and tunnel sites may also be listed upon this waiver and be waived from payment of the maintenance fee, and that a notice of intent to hold for these sites is required to be recorded by the December 30th immediately following the filing of this waiver.

6. The undersigned understand and acknowledge that pursuant to 43 U.S.C. 1212 and 18 U.S.C. 1001, the filing or recording of a false, fictitious, or

fraudulent document with the Bureau of Land Management may result in a fine of up to \$250,000, a prison term not to exceed five years, or both. The mining claims, mill or tunnel sites for which this waiver from payment of the maintenance fees is requested are: CLAIM OR SITE NAME BLM RECORDATION SERIAL NUMBER 1. BC GOLD #3 AMC 389633 BC GOLD #5 AMC 399772 AMC 399773 BC GOLD #6 3. **CW'S PLACE** AMC 413461 AMC 413462 INDIAN CREEK 6. 7. 8. 9. 10. The owner(s) (claimants) of the above mining claims and sites are: JIM PRESSLEY (Owner's Name - Please Print) Owner's Signature) 8803 W. SELDON LANE (Street or P.O. Box) **PEORIA** AZ 85345 (City) (State) (Zip Code) **ROBERT ALLISON** (Owner's Signature) (Owner's Name - Please Print) 15129 W. ROY ROGERS ROAD (Street or P.O. Box) SURPRISE AZ 85387 (State) (Zip Code) (City) **DENNIS BRODERICK** (Owner's Name - Please Print) 13139 N. 21ST AVENUE (Street or P.O. Box) **PHOENIX** ΑZ 85029 (Zip Code) (City) (State) 1/2

RECEIVED BLM AZ STATE OFFICE

2013 AUG 21 P 12: 14

PHOENIX. ARIZONA

(Owner's Name - Please Print)	(Owner's Signature)						
O BOX 1503	BLACK CANYON CITY	AZ	85324				
(Street or P.O. Box)	(City)	(State)	(Zip Code)				
(Owner's Name - Please Print)	(Own	er's Signature)					
(Street or P.O. Box)	(City)	(State)	(Zip Code)				
(Owner's Name - Please Print)	(Own	er's Signature)					
(Street or P.O. Box)	(City)	(State)	(Zip Code)				
(Owner's Name - Please Print)	(Own	er's Signature)					
(Street or P.O. Box)	(City)	(State)	(Zip Code)				

INSTRUCTIONS

- 1. This certification is made under the provisions of §1744 of Title 43 and § 28-28k of Title 30 of the United States Code; and the regulations thereunder (43 CFR Part 3830).
- 2. The claimant(s) must fill in the dates in paragraph 1 for the beginning and ending of the assessment year for which this waiver is sought.
- 3. The claimant(s) must fill in the date in paragraph 2 for the beginning of the assessment year for which this waiver is sought.
- All claim and site names and Bureau of Land Management (BLM) serial numbers must be listed for the mining claims, mill sites, and tunnel sites for which the waiver is sought.
- 5. All owners of the mining claims, mill sites, and tunnel sites and their addresses must be given.
- 6. This waiver form must be signed by all the claimants or their designated agent, in original form. If an agent is designated, a notarized designation of agent, signed by all of the claimants with proper address given, must be submitted with this waiver.
- 7. This form must be filed no later than September 1st for the upcoming assessment year in the BLM State Office where the mining claims or sites are recorded, or the waiver cannot be granted by the BLM. (Example: To obtain a waiver for the assessment year 2012, which begins on September 1, 2011, you must qualify for and file for a waiver no later than September 1, 2011, in the proper BLM State Office.)
- 8. For all mining claims which require assessment work, you must record an affidavit of labor on or before the December 30th immediately following the filing of this waiver. For all other mining claims or sites waived, you must record a notice of intent to hold on or before the December 30th immediately following the filing of this waiver.

Mill and tunnel sites may also be listed upon this waiver and be waived from payment of the maintenance fee. A notice of intent to field for these sites is required to be filed by the December 30th following the filing of this waiver.

FOR OFFICIAL USE ONLY

MECEIVED MEM AZ STATE OFFICE

2013 AUG 21 P 12: 14

PHOENIX. ARIZONA

When F	Recorded Return	n Document to:			Am	c 3894	33
Jim 88	n Pressley	Seldon La.				23894 3997	
Pec	oria, AZ	85345				395	867
		is a change of address.					
		3828473					
E-mail a	address: <u>Jaf</u>	odep@aol·con	1				
AFFIDA	AVIT OF PERFO	DRMANCE OF ANNUAL W	/ORK			angue .	Œ
1. State	e of Arizona, Cou	unty of <u>Yavapai</u>	SS:	BLM			
2. I (Na	me) Jim	Pressley	·	Date Stamp		E	S S
3. Resid	de at (Address)	8803 W. Se	ldon Ln.	, , , , ,		PHOENIX, ARIZONA	A THOU
City P	eoria	County Mc	aricopa			<u>></u> ω	T CF
eighteei U.S.C. correct	n years of age, a 1001 pertaining according to the	being duly sworn, do and that all of the facts set to the filing of false, fictitious best of my knowledge, infoddress (If not shown in Iten	forth in this affidavit, sub is, or fraudulent stateme ormation and belief.	ject to th	e provisior	is and pena	alties of 18
expense	e of the owner(s	acquainted with the mining) of said claim(s). Said con _ (optional) Mining District;	tiguous group of claims,	improve listed on	this docur	e made by a ment, are si Arizona.	and at the ituated in th
		, , ,				1	
Line No.	MINNER	CLAIM/SITE NAME	COUNTY RECORDE DATA (If available)		TWP	RNG	SEC
1	389633	BC G000 #3	B 4584 P 35 63/28/200		9N	2E	21
2	299772	BC GOLD #10	B 4730 P4		anl	25	21

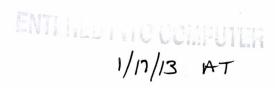
3

4

5

6

Form: MCF108 Revised Jan. 2006 Page 1 of 2



				BLM Date Stamp		PHOENIX, ARIZON	2012 DEC 20 A III	BLM AZ STATE OFF
7							39	<u> </u>
8								
9		,						
10								
7. That Jim P 8. That	nber 1, 20 <u>【2</u> aid claim(s) or guous group o the following p	dates starting at 12 o'clock not at least \$	dollars worth of wollows group of cland the land	vork and implaims for the boocation work	rovements venefit of all	were done , wholly or posed herein:	and per partly o	rformed utside of
	PIRED AND	,	,					
SUBSC	MIDED AND	SWORN TO before me, a No	tary Public, this _	to The or	day of Dec	ember 2	20 12	-
SUBSC	Scar	E Heerea II	tary Public, this _	10 TH	day of Dec	ember 2	20_12	
Ву:	SC2R		tary Public, this _	10 m		Notary Pi Marico	opa C	
By:	Scap	Ptreeces 11	tary Public, this _	20 1		OSCAR I Notary Pr Marico My Comm. Ext	ublic	

Form: MCF108 Revised Jan. 2006 Page 2 of 2

This form is available from the Arizona Department of Mines & Mineral Resources and may be reproduced.

100	14/11/2	. 00010					
☐ Check	here is this	is a change of address.					
Telephone:	602.	882.8473					
E-mail addre	ess: ja(odep@aol.com	n				
				A	mc 39	5867	
					39	9112	
AFFIDAVIT	OF PERFO	RMANCE OF ANNUAL WO	ORK			•	
						7 2	<u>m</u>
1. State of A	Arizona, Cou	inty of Yavapai	ss:	BLM		30 7	3
2. I (Name)	Jim	Pressley		Date Stamp		置 胃	NR
3. Reside at	(Address)	8803 W. Sel	don Ln.			DIIZ DEC 20 A II:] PHOENIX, ARIZON	国道
						RIZ A	E O
City Pear	cia	County Mo	ricopa			≘ =	OFF C
			•			20	174
		<u>45 </u>					
		to the filing of false, fictitious					
correct acco	ording to the	best of my knowledge, info	rmation and belief.				
4. Owner's r	name and a	ddress (If not shown in Item	s 1-3 above)			and an area to the same and a same and a	
				<u> </u>			
5. That I am	personally	acquainted with the mining	claim(s). The work and	improver	nents were	e made by	and at the
		of said claim(s). Said conti					
Black (anuon	_ (optional) Mining District;	VavaDai		County,	Arizona.	
	•					Γ	
Line No.	AMC NUMBER	CLAIM/SITE NAME	COUNTY RECORDE DATA (If available)		TWP	RNG	SEC
1 3	95867	BC 60LD #4	B4647 P-9		9N	2E	16,17
2 3	99772	BC GOLD #5	02/09/20 B 4730 P-3 03/19/2	010	9N	2E	21
3	*						
4			8				
					*		
5					4		
6					-	<u></u>	

Form: MCF108 Revised Jan. 2006 Page 1 of 2

When Recorded Return Document to:

				Date Stamp		OEMIX ARIZ	0EC 20 A	RECEIVED	
						Ö	4 5	H	_
7							0 1	G .	_
8		, «							_
9				0					_
10									
Septer upon s a conting 7. Tha	mber 1, 20 12 is aid claim(s) or guous group of the following Pressley it the work and	dates starting at 12 o'clock near at least \$	guous group of clean the not including the seriorm the work and the serior seri	aims for the to location work	penefit of controls of the control of the cont	of all, v	wholly o	n:	utside of
	7 5		7						
9. Dat	ed:///20/	Signature:	In/	ulry					
SUBS	CRIBED AND	SWORN TO before me, a N	lotary Public, this	20TK	_ day of	Dec	cembe	P20 12	
By: <u>〈</u> Notar	y Public a	R HERRERA	,,				Notary Pu Marico	HERRERA Iblic - Arizor Opa County Dires Aug 14	1a
Bure: Arizo	au of Land Ma ona State Offic	anagement ce	Check I	Claims: No.: <u>Coo</u> t No.: _ Q M Use Only	/_Ir	nit. <u>Y</u>	1CT-7)(O +	

BLM

Form: MCF108 Revised Jan. 2006 Page 2 of 2

United States Department of the Interior Bureau of Land Management

Receipt

LANDS/RECREATION & PLANNING ONE N CENTRAL AVE PHOENIX, AZ 85004 -2203 Phone: 602-417-9200

No:

2711740

Transaction #: 2794007

Date of Transaction: 12/20/2012

CUSTOMER:

JAMES PRESSLEY JR 8803 W SELDON LN

PEORIA, AZ 85345-2518 US

LINE #	QTY	DESCRIPTION	REMARKS	UNIT PRICE	TOTAL
1	1.00	LOCATABLE MINERALS / MINING CLAIMS- NOT NEW-UNADJUD,ONE AUTH NO. ONLY / MINING CLAIM MONEY RECEIVED CASES: AMC389633/\$40.00	POL 2012/4	- n/a -	40.00
2	1.00	LOCATABLE MINERALS / MINING CLAIMS- NOT NEW-UNADJUD,ONE AUTH NO. ONLY / MINING CLAIM MONEY RECEIVED CASES: AMC413461/\$20.00	NOI 2012/2	- n/a -	20.00
TOTAL: \$0					

	PAYMENT INFORMATION								
NOTE: It	NOTE: Items will appear on credit card statement as "Bureau of Land Mgmt CO".								
1	AMOUNT:	60.00	POSTMARKED:	N/A					
	TYPE:	CREDIT CARD	RECEIVED:	12/20/2012					
		PRESSLEY JR, JAMES 8803 W SELDON LN PEORIA AZ 85345-2518 US							
	CARD NO:	XXXXXXXXXXXX7564	AUTH CODE:	033913					
u u	NAME ON CARD:	JAMES A PRESSLEY JR							
	EXPIRES:	10/2014							
	SIGNATURE:								

This receipt was generated by the automated BLM Collections and Billing System and is a paper representation of a portion

of the official electronic record contained therein.

Form 3830-2 (September 2010)

DEPARTM OF THE INTERIOR BUREAU OF LAND MANAGEMENT

5/50

FORM APPROVED OMB NO. 1004-0114 Expires: August 31, 2013 AMC 389633 AMC 3997772

MAINTENANCE FEE WAIVER CERTIFICATION

SEE INSTRUCTIONS ON PAGE 2

2. The undersigned and all relative United States of America or	ated parties owned te September 1, 2012	n or fewer mining clain	eptember 1, 2012 and ending on September 1, 2013. ns, mill, or tunnel sites located and maintained on Federal lands in the AMC 41346 or each mining claim listed prior to filing this waiver and understand the	at b
filing this form, an affidavit	of assessment work	must be recorded by the	December 30th following the filing of this waiver.	
4. The undersigned understand assessment year only), a not	that if the assessmentice of intent to hold r	t work obligation has neciting this condition n	not yet come due under 30 U.S.C. 28 (for those claims in their first must be recorded by the December 30th following the filing of this waiv	er.
5. The undersigned understand	that mill and tunnel	sites may also be listed	upon this waiver and be waived from payment of the maintenance fee, the December 30th immediately following the filing of this waiver.	and
6. The undersigned understand	and acknowledge the	at pursuant to 43 U.S.C	1. 1212 and 18 U.S.C. 1001, the filing or recording of a false, fictitious, in a fine of up to \$250,000, a prison term not to exceed five years, or bo	or th.
7. The mining claims, mill or t	unnel sites for which	this waiver from paym	ent of the maintenance fees is requested are:	
	CLAIM OR SITE	ENAME	BLM RECORDATION SERIAL NUMBER	
1. BC GOLD #3			✓ AMC 389633	
2. BC GOLD #5			AMC 399772	
3. BC GOLD #6			AMC 399773	
4. CW'S PLACE			AMC 413461	
5. INDIAN CREEK			AMC 413462	
6.				
7.				
8.				
9.				
10.				
The owner(s) (claimants) of the	above mining claims a	and sites are:	\mathcal{A} . \mathcal{A}	
Jim Pressley	Name - Please Print)		www.ris Signature	-
8803 W. Seldon Ln.	Name - Flease Finit)		((wher's signature)	
	et or P.O. Box)			
Peoria	AZ	85345		
(City)	(State)	(Zip Code)		
Robert Allison			Rut aller	
(Owner's N	Vame - Please Print)		(Owner's Signature)	-
15129 W. Roy Rogers Rd.			BI 2	
(Stre	et or P.O. Box)		¥	
Surprise	AZ	85387	AZR AZR	
(City)	(State)	(Zip Code)	No.	
Dennis Broderick Pen	NISP BRO Jame - Please Print)	DERICK	Denus Horosoft	-
,	vame - Please Filit)		(Owners standard)	
13139 N. 21st AVE. (Stre	eet or P.O. Box)		NA FIC	
Phoenix	AZ	85029	ω μ	
PG 1 of 2 og (City)	(State)	(Zip Code)	ENTERED IN COMPUTER	
(Continued on page 2)			family of heart streether and the streether st	

Glenn Mellott	Malte		personal distribution of the second of the s
(Owner's Name - Please Print)	(Owner's	Signature)	
P. O BOX 1503	BLACK CANYON CITU	, AZ	85324
(Street or P.O. Box)	(City)	(State)	(Zip Code)
(Owner's Name - Please Print)	(Owner's	Signature)	
(Street or P.O. Box)	(City)	(State)	(Zip Code)
(Owner's Name - Please Print)	(Owner's	Signature)	
(Street or P.O. Box)	(City)	(State)	(Zip Code)
(Owner's Name - Please Print)	(Owner's	Signature)	
(Street or P.O. Box)	(City)	(State)	(Zip Code)
Fitle 18 U.S.C. Section 1001 and Title 43 U.S.C. Section 1212 makes it a cargency of the United States any false, fictitious or fraudulent statements or	crime for any person knowingly and willfull representations as to any matter within its j	y to make to any curisdiction.	lepartment or

- 1. This certification is made under the provisions of §1744 of Title 43 and § 28-28k of Title 30 of the United States Code; and the regulations thereunder (43 CFR Part 3830).
- 2. The claimant(s) must fill in the dates in paragraph 1 for the beginning and ending of the assessment year for which this waiver is sought.
- 3. The claimant(s) must fill in the date in paragraph 2 for the beginning of the assessment year for which this waiver is sought.
- 4. All claim and site names and Bureau of Land Management (BLM) serial numbers must be listed for the mining claims, mill sites, and tunnel sites for which the waiver is sought.
- 5. All owners of the mining claims, mill sites, and tunnel sites and their addresses must be given.
- 6. This waiver form must be signed by all the claimants or their designated agent, in original form. If an agent is designated, a notarized designation of agent, signed by all of the claimants with proper address given, must be submitted with this waiver.
- 7. This form must be filed no later than September 1st for the upcoming assessment year in the BLM State Office where the mining claims or sites are recorded, or the waiver cannot be granted by the BLM. (Example: To obtain a waiver for the assessment year 2012, which begins on September 1, 2011, you must qualify for and file for a waiver no later than September 1, 2011, in the proper BLM State Office.)
- 8. For all mining claims which require assessment work, you must record an affidavit of labor on or before the December 30th immediately following the filing of this waiver. For all other mining claims or sites waived, you must record a notice of intent to hold on or before the December 30th immediately following the filing of this waiver.
- 9. Mill and tunnel sites may also be listed upon this waiver and be waived from payment of the maintenance fee. A notice of intent to hold for these sites is required to be filed by the December 30th following the filing of this waiver.

PHOENIX. ARI OFFICE

FOR OFFICIANA

(Form 3830-2, page 2)

PG2 42 CD

			9633
BLM Date Stamp	PHOENIX, AR	. 2011 DEC - 2 /	RECEIVE MAZ STATE
	ited State	es, mor	e than
	Date Stamp	Stamp ARIZONA citizen of the United State	

5. That I am personally acquainted with the mining claim(s). The work and improvements were made by and at the expense of the owner(s) of said claim(s). Said contiguous group of claims, listed on this document, are situated in the

Black Canyon (optional) Mining District; Yavapai County, Arizona

	T	T				
Line No.	AMC NUMBER	CLAIM/SITE NAME	COUNTY RECORDER DATA (If available)	TWP	RNG	SEC
1	395867	BCGold #4	B 4647 P-971 02/09/2009	9 N	2E	16,17
2	399772	BCGold #5	B4730 P-3 03/19/2010	9N	2E	2/
3						
4						
5		<u> </u>				
6						

Form: MCF108 Revised Jan. 2006

Page 1 of 2

ENTERED INTO COMPUTER

	BLM Date Stamp		RECEIVED ZSTATE OFFICE JEC -2 A II: 05 JEC -2 A II: 05
7			
8			
9			
10			
September 1, 20 // at least \$ 200 dollar upon said claim(s) or upon one or more of a contiguous a contiguous group of claims for the benefit of all, not income the second serious of a contiguous group of claims for the benefit of all, not income for the second serious for the benefit of all, not income for the second serious for the second se	group of claims for the bercluding the location work. the work and improvement enh Me // off Road repair,	nefit of all, who	olly or partly outside of herein: <u>UIm Press</u> led
9. Dated: ///29///_ Signature:	Mus		
SUBSCRIBED AND SWORN TO before me, a Notary F	Public, this 29 d	ay of Hovemb	or 20 11
Ву:		SQLTILL TO A STATE OF THE SQL	NICK MARTINEZ
Notary Public Nock Martinez			otary Public - Arizona Maricopa County mm. Expires Oct 18, 2015
My Commission Expires OC+ 18 2015	\	IN OU	Time. Expires Oct 18, 2015
Bureau of Land Management Arizona State Office www.az.blm.gov	No. of Claims: 2 Check No.: 2 Receipt No.: 24 For BLM Use Only	x \$10 = Init. 7387	= 30 Simo

Form: MCF108 Revised Jan. 2006 Page 2 of 2

When R		n Document to:			Ar	ne 386	9633	
-880 Peo	23 W S	cidon tn.	e .			39	977	2
3	35 345							
☐ Che	eck here is this	is a change of address.						
		882-8473						
		pdep Qaol. com	•					
AFFIDA	VIT OF PERF	ORMANCE OF ANNUAL W	ORK	Γ			3	-
							DEC	> >
1. State	of Arizona, Co	unty of Yavapa	, ss:	BLM		OENIX, ARIZONA	C	200
2. I (Nan	1 -	\wedge		Date		Þ	2	AE A
	,	8803 W. Se	Idon kn	Stamp		?IZ	> {	
o. reola	c at (Address)	0000				2	=	
City /	Sannia	County	2001000			, de la constitución de la const)	7
			32-2	L				
State 4	ZZip <u>85</u>	345 being duly sworn, de and that all of the facts set for	pose and say that I am	a citizen o	f the Un	ited States	s, more t	han 18
U.S.C. 1	001 pertaining	to the filing of false, fictitious	s, or fraudulent stateme	nts with the	e United	States, a	re true a	nd
		e best of my knowledge, info address (If not shown in Item						
		,						
5. That I expense	am personally of the owner(s	acquainted with the mining (s) of said claim(s). Said conti	claim(s). The work and	improvement	ents wer	e made by	and at t	he
				iisted on ti			Silualeu	ווו נוופ
13/20	ic cerryo	<u>৷</u> (optional) Mining District;	Java pai		County	, Arizona.		
Line No.	AMC NUMBER	CLAIM/SITE NAME	COUNTY RECORDE DATA (If available)		TWP	RNG	SEC	
1	389633	BCGold #3	B-4584 P3	55	9N	2E	21	
2	399773	BCGold #3 BCGold #6	B4730 P4 03/19/20	10	M	2E	21	
3								
4							N	
5								
6								

Form: MCF108 Revised Jan. 2006 Page 1 of 2

	RECEIVED RECEIVE RECEIVED RECE
7	
8	
9	
10	
8. That the work and improvements performed were:	the work and improvements described herein: <u>Uim Press</u> enis Broderick, Michael Tomlin Road repair, Soil and grave
9. Dated: ///29/// Signature:	and a standard of the
By:	NICK MARTINEZ Notary Public - Arizona Maricopa County My Comm. Expires Oct 18, 2015
Bureau of Land Management Arizona State Office www.az.blm.gov	No. of Claims: $\frac{2}{CC}$ x \$10 = $\frac{30}{CM}$ Check No.: $\frac{CC}{2473872}$ Init. $\frac{2473872}{CM}$ For BLM Use Only

Form: MCF108 Revised Jan. 2006 Page 2 of 2

United States Departm of the Interior Bureau of Land Management

LANDS/RECREATION & PLANNING ONE N CENTRAL AVE PHOENIX, AZ 85004 -2203

Phone: 602-417-9200

Receipt

No:

2473872

Transaction #: 2550236

Date of Transaction: 12/02/2011

ENTERED INTO COMPUTER

CUSTOMER:

JAMES PRESSLEY JR 8803 W SELDON LN PEORIA,AZ 85345-2518 US

LINE #	QTY	DESCRIPTION	REMARKS	UNIT PRICE	TOTAL
1	1.00	LOCATABLE MINERALS / MINING CLAIMS-NOT NEW- UNADJUD,ONE AUTH NO. ONLY / MINING CLAIM MONEY RECEIVED CASES: AMC395867/\$40.00		- n/a -	40.00
			TOTA	L:	\$40.00

	PAYMENT INFORMATION						
NOTE: Iten	OTE: Items will appear on credit card statement as "Bureau of Land Mgmt CO".						
1	AMOUNT:	40.00	POSTMARKED:	N/A			
	TYPE:	CREDIT CARD	RECEIVED:	12/02/2011			
		PRESSLEY JR, JAMES 8803 W SELDON LN PEORIA AZ 85345-2518 US					
	CARD NO:	XXXXXXXXXXXX7564	AUTH CODE:	051813			
	NAME ON CARD:	JAMES A PRESSLEY JR					
	EXPIRES:	10/2014					
	SIGNATURE:						

z.	REMARKS	

This receipt was generated by the automated BLM Collections and Billing System and is a paper representation of a portion of the official electronic record contained therein.

Form 3830-2 (September 2010)

U D STATES DEPARTMAN OF THE INTERIOR BUREAU OF LAND MANAGEMENT

MAINTENANCE FEE WAIVER CERTIFICATION



FORM APPROVED OMB NO. 1004-0114

Expires: August 31, 2013

SEE INSTRUCTIONS ON PAGE 2

This small miner waiver is filed for the assessment year beginning on September 1, 2011 and ending on September 1, 2012.
 The undersigned and all related parties owned ten or fewer mining claims, mill, or tunnel sites located and maintained on Federal lands in the United States of America on September 1, 2011

3. The undersigned have performed the assessment work required by law for each mining claim listed prior to filing this waiver and understand that by filing this form, an affidavit of assessment work must be recorded by the December 30th following the filing of this waiver.

4. The undersigned understand that if the assessment work obligation has not yet come due under 30 U.S.C. 28 (for those claims in their first assessment year only), a notice of intent to hold reciting this condition must be recorded by the December 30th following the filing of this waiver.

5. The undersigned understand that mill and tunnel sites may also be listed upon this waiver and be waived from payment of the maintenance fee, and that a notice of intent to hold for these sites is required to be recorded by the December 30th immediately following the filing of this waiver.

6. The undersigned understand and acknowledge that pursuant to 43 U.S.C. 1212 and 18 U.S.C. 1001, the filing or recording of a false, fictitious, or fraudulent document with the Bureau of Land Management may result in a fine of up to \$250,000, a prison term not to exceed five years, or both.

7. The mining claims, mill or tunnel sites for which this waiver from payment of the maintenance fees is requested are: CLAIM OR SITE NAME BLM RECORDATION SERIAL NUMBER 1. BC GOLD #3 AMC 389633 BC GOLD #5 AMC 399772 BC GOLD #6 3 AMC 399773 4. 6. 7. 8. 9. 10. The owner(s) (claimants) of the above mining claims and sites are: Jim Pressley (Owner's Name - Please Print) (Owner's Signature) 8803 W. Seldon Ln. (Street or P.O. Box) Peoria AZ 85345 (City) (State) (Zip Code) Robert Allison Kut all (Owner's Name - Please Print) (Owner's Signature) 15129 W. Roy Rogers Rd. (Street or P.O. Box) Surprise 85387 (City) (State) (Zip Code) Dennis Broderick (Owner's Name - Please Print) 13139 N. 21st Ave. (Street or P.O. Box) **Phoenix** 8-18-11 ΑZ 85029 (City) (State) (Zip Code) (Continued on page 2)

(Owner's Name - Please Print)	(Ov	vner's Signature)	
7756 E. ROcking J Ln.	Dewley	AZ	86327
(Street or P.O. Box)	(City)	(State)	(Zip Code)
(Owner's Name - Please Print)	(Ow	vner's Signature)	
(Street or P.O. Box)	(City)	(State)	(Zip Code)
(Owner's Name - Please Print)	(Ow	mer's Signature)	
(Street or P.O. Box)	(City)	(State)	(Zip Code)
(Owner's Name - Please Print)	(Ow	ner's Signature)	
(Street or P.O. Box)	(City)	(State)	(Zip Code)

INSTRUCTIONS

- This certification is made under the provisions of §1744 of Title 43 and § 28-28k of Title 30 of the United States Code; and the regulations thereunder (43 CFR Part 3830).
- The claimant(s) must fill in the dates in paragraph 1 for the beginning and ending of the assessment year for which this waiver is sought.
- The claimant(s) must fill in the date in paragraph 2 for the beginning of the assessment year for which this waiver is sought. 3.
- All claim and site names and Bureau of Land Management (BLM) serial numbers must be listed for the mining claims, mill sites, and tunnel sites for which the waiver is sought.
- All owners of the mining claims, mill sites, and tunnel sites and their addresses must be given.
- This waiver form must be signed by all the claimants or their designated agent, in original form. If an agent is designated, a notarized designation of agent, signed by all of the claimants with proper address given, must be submitted with this waiver.
- This form must be filed no later than September 1st for the upcoming assessment year in the BLM State Office where the mining claims or sites are recorded, or the waiver cannot be granted by the BLM. (Example: To obtain a waiver for the assessment year 2012, which begins on September 1, 2011, you must qualify for and file for a waiver no later than September 1, 2011, in the proper BLM State Office.)
- For all mining claims which require assessment work, you must record an affidavit of labor on or before the December 30th immediately following the filing of this waiver. For all other mining claims or sites waived, you must record a notice of intent to hold on or before the December 30th immediately following the filing of this waiver.
- Mill and tunnel sites may also be listed upon this waiver and be waived from payment of the maintenance fee. A notice of intent to hold for these sites is 9. required to be filed by the December 30th following the filing of this waiver.

PHOENIX, ARIZONA

h0:01 ∀ S1 90V 1187

FOR OFFICIAL USE ONLY

(Continued on page 3)

88	in Fres	urn Document to: SS / E W Eldon Ln 85345				89633
C Teleph	heck here is th one: <u>600</u> - address: <u></u>	is is a change of address. - 882 - 8473 apdep@Ad-, Con	1			
See S	12-20	NTO COMPUTER			-	<u> </u>
AFFIDA	AVIT OF PERF	ORMANCE OF ANNUAL	WORK		E E	N A.T
2. I (Nai	me)lin de at (Address)	Dunty of Yavapa Pressley 8803 W. County 1	Seldon In	BLM Date Stamp	ARIZON	RECEIVED AZ STATE OFFICE NOV 29 P 12: 06
U.S.C. 1 correct a 4. Owne	001 pertaining according to the r's name and a	being duly sworn, de and that all of the facts set to the filing of false, fictition be best of my knowledge, infaddress (If not shown in Iter acquainted with the mining of said claim(s). Said con	us, or fraudulent statemen formation and belief. ms 1-3 above).	ts with the United	d States, a	naities of 18 re true and
		s) of said claim(s). Said con _ (optional) Mining District	aguous group of claims, in	sted on this docu	ment, are s	situated in the
Line No.	AMC NUMBER	CLAIM/SITE NAME	COUNTY RECORDER DATA (If available)		RNG	SEC
1	395867	BCGold #4 BCGold #5	B 4647 P-97 02/09/2009		2E	16,17
2	399772	BCGold #5	B4730 P-3 03/19/20		2E	21
3						
4						
6						
			1	1	l	1 1

Form: MCF108 Revised Jan. 2006 Page 1 of 2

AMC 395867

,					BLM Date Stamp		PHOENIX, ARIZONA	2010 NOV 29 P 12: 06	RECEIVED BLM AZ STATE OFFICE
	7								
	8			,					
	9						7		
L	10								
7. <u>()</u>	That	aid claim(s) or guous group of the following p	lates starting at 12 o'clock not at least \$	dollars worth of we guous group of clai not including the lo erform the work and is Broder is re: Road r	ork and improms for the bacation work. d improvements.	rovements venefit of all, ents describ	were done and wholly or property of the proper	Jim	formed utside of Pressley,
9.	Dated	1:///29/10	2 Signature:	r Puly	/				
SI	JBSC		SWORN TO before me, a Not	tary Public, this	29th	day of <u></u>	0V2	010	
Ву	/:	Jim P	Postey				OFFICIA	U CEAL	
No	otary F	Public	velone then	<u> </u>		N	DARLEN OTARY PUBLIC	E HUI	I TV
My	/ Com	mission Expire	» July 14,20	713			MARICOP/ My Comm. Expire	COUNTY By July 14	, 2012
Ar	izona	of Land Mana State Office blm.gov	ngement	No. of Clai Check No.: Receipt No For BLM Us	: CC	x \$1 Init \\\\5303	34 j	30 M	- /

Form: MCF108 Revised Jan. 2006 Page 2 of 2

-	Ď,	eoria,	A2. 85345					
1	Teleph	one: <u>602</u> -	is is a change of address. 882-8473 Adep @ACL.(a	om				
_	FFID	N/IT OF BED					~	
1. 2. 3.	. State . I (Nar	of Arizona, Come) / / / / le at (Address)		ss:	BLM Date Stamp	HOENIX. ARIZONA	NOV 29 F	RECEIVED
U. co 4.	S.C. 1 orrect a Owne That I pense	001 pertaining according to the r's name and a am personally of the owner(s	being duly sworn, de and that all of the facts set to the filing of false, fictitious best of my knowledge, information of the facts set to the filing of false, fictitious best of my knowledge, information of the facts of the	is, or fraudulent statement ormation and belief. ns 1-3 above) claim(s). The work and i	mprovements we isted on this docu	ons and ped States,	enalties of are true a	of 18 and
	Line No.	AMC NUMBER	CLAIM/SITE NAME	COUNTY RECORDED DATA (If available)		RNG	SE	С
	1	лмс 389 <i>6</i> 33	BLGold #3	B-4584 P35	5 9N	2E	12	$\overline{}$
			BC Gold # 6	B 4730 P4 03/19/2010	911	2E	21	
	3							
	4							_
	5					-	-	_

When Recorded Return Document to:

Form: MCF108 Revised Jan. 2006 Page 1 of 2

				-0	2	
		BLM Date Stamp		PHOENIX. ARIZONA	2010 NOV 29 P 12: 07	
7						
8						
9						
10						
a contiguous group of claims for the benefit of all 7. That the following persons were employed to pen Mellott, Rob Allison, Den 8. That the work and improvements performed we sampling, debris removed.	perform the work a pris Broder vere: <u>Road r</u>	nd improvem	ents descrit			
9. Dated: <u>///29//0_</u> Signature:	while					
SUBSCRIBED AND SWORN TO before me, a N	Notary Public, this	ayth	day of	<u> </u>	20_[0	
By: Jim Pressley		-		OFFI	ICIAL SEAL	7
Notary Public <u>Lancene Hun</u>	<u> </u>			DARLI NOTARY PUBI	ENE HUNT LIC - State of Arizo COPA COUNTY	na
My Commission Expires July 19, 20	013			My Comm. E	xpires July 14, 201	12
	No. of C	00		S10 =	100C	
Bureau of Land Management Arizona State Office	Check N	0	Init 2530	34	111	
www.az.blm.gov	Receipt 1 For BLM		7000	1		
	101 22111					1

Form: MCF108 Revised Jan. 2006 Page 2 of 2

United States Depart at of the Interior Bureau of Land Management

LANDS/RECREATION & PLANNING ONE N CENTRAL AVE PHOENIX, AZ 85004 -2203 Phone: Receipt

No:

2253034

1	saction #: 2324242 of Transaction: 11/29/2010		
		CUSTOMER:	
	JAMES PRESSLEY JR		
1 1	8803 W SELDON LN		
	PEORIA,AZ 85345-2518 US		

LINE #	QTY	DESCRIPTION	REMARKS	UNIT PRICE	TOTAL
1	1.00	LOCATABLE MINERALS / MINING CLAIMS-NOT NEW- UNADJUD,ONE AUTH NO. ONLY / MINING CLAIM MONEY RECEIVED CASES: AMC395867/\$40.00	POL 2010/4	- n/a -	40.00
TOTAL: 5					\$40.00

	PAYMENT INFORMATION							
NOTE: Iter	NOTE: Items will appear on credit card statement as "Bureau of Land Mgmt CO".							
1	AMOUNT:	40.00	POSTMARKED:	N/A				
	TYPE:	CREDIT CARD	RECEIVED:	11/29/2010				
		PRESSLEY JR, JAMES 8803 W SELDON LN PEORIA AZ 85345-2518 US						
	CARD NO:	XXXXXXXXXXX6171	AUTH CODE:	061314				
	NAME ON CARD:	JAMES A PRESSLEY JR						
	EXPIRES:	11/2013						
	SIGNATURE:							

REMARKS	

This receipt was generated by the automated BLM Collections and Billing System and is a paper representation of a portion of the official electronic record contained therein.

Form 3830-2 (March 2007)

UNITED STATES DEPARTMENT OF THE INTERIOR BUREAU OF LAND MANAGEMENT



Amc 399772

FORM APPROVED OMB NO. 1004-0114 Expires: February 28, 2010

AMC 389633

MAINTENANCE FEE WAIVER CERTIFICATION SEE INSTRUCTIONS ON REVERSE

1. This small miner waiver is filed for the assessment year beginning at noon on September 1, 2010 and ending at noon on September 1, 2011.

 The undersigned and all related parties owned ten or fewer mining claims, mill, or tunnel sites located and maintained on Federal lands in the United States of America on September 1, 2010.

- 3. The undersigned have performed the assessment work **required by law** for each mining claim listed **prior to filing this waiver** and understand that by filing this form; an affidavit of assessment work **must** be recorded by the December 30th following the filing of this waiver.
- 4. The undersigned understand that if the assessment work obligation has not yet come due under 30 U.S.C. 28 (for those claims in their first assessment year only); a notice of intent to hold reciting this condition **must** be recorded by the December 30th following the filing of this waiver.
- 5. The undersigned understand that mill and tunnel sites may also be listed upon this waiver and be waived from payment of the maintenance fee; and that a notice of intent to hold for these sites is required to be recorded by the December 30th immediately following the filing of this waiver.
- 6. The undersigned understand and acknowledge that pursuant to 43 U.S.C. 1212 and 18 U.S.C. 1001; the filing or recording of a false, fictitious, or fraudulent document with the Bureau of Land Management may result in a fine of up to \$250,000, a prison term not to exceed five years, or both.
- 7. The mining claims, mill or tunnel sites for which this waiver from payment of the maintenance fees is requested are:

	CLAIM OR SI	TE NAME	2	BLM RECORDATION SERIAL NUMBER
1. BC GOLD #3				AMC 389633
2. BC GOLD # 5	***************************************			AMC 399772
3. BC GOLD #6	·			AMC 399773
4.				(173
5.				1 M 2010
6.				RE AZ) AUG
7.				ECE ST/ JG 30
8.				A THE
9.				P EO
10.				IVED TE OFF ARIZON
The owner(s) (claimants) of the	ne above mining claims	s and sites are		0 E
Jim Pressley		and sties dec.		and In his
(Owner)	s Name - Please Print)		(Øwner's Signature)
8803 W. Seldon Ln.			(
(St	reet or P.O. Box)			
Peoria	AZ	85345		
(City)	(State)	(Zip Code)		
			" C.	0
Robert Allison	s Name - Please Print		Rat	Mesalle
	s Name - Flease Frint)		(Owner's Signature)
51729 W. Roy Rogers Rd.	reet or P.O. Box)			
Surprise	AZ	_85387		
(City)	(State)	(Zip Code)		
Dennis Broderick	annist:	Shorend	Demi	WP Bridgeson
	s Name - Please Print)			(Owner's Signature)
13139 N 21st Ave. (St	reet or P.O. Box)			
Phoenix	AZ	_85029		
(City)	(State)	(Zip Code)		

3/50

Glenn Mellott	4/m	Alew	
(Owner's Name - Please Print)		Owner's Signature)	
17756 E. Rocking J Ln.	Dewey	AZ	86327
(Street or P.O. Box)	(City)	(State)	(Zip Code)
(Owner's Name - Please Print)	(0	Owner's Signature)	
(Street or P.O. Box)	(City)	(State)	(Zip Code)
(Owner's Name - Please Print)		Owner's Signature)	
(Street or P.O. Box)	(City)	(State)	(Zip Code)
(Owner's Name - Please Print)	(0	Owner's Signature)	j.
(Street or P.O. Box)	(City)	(State)	(Zip Code)

INSTRUCTIONS

- This certification is made under the provisions of § 1744 of Title 43 and § 28-28k of Title 30 of the United States Code; and the regulations thereunder (43 CFR Part 3830).
- The claimant(s) must fill in the dates in paragraph 1 for the beginning and ending of the assessment year for which this waiver is sought.
- The claimant(s) must fill in the date in paragraph 2 for the beginning of the assessment year for which this waiver is sought.
- All claim and site names and Bureau of Land Management (BLM) serial numbers must be listed for the mining claims, mill sites, and tunnel sites for which the waiver is sought.
- All owners of the mining claims, mill sites, and tunnel sites and their addresses must be given.
- 6. This waiver form must be signed by all the claimants or their designated agent, in original form. If an agent is designated, a notarized designation of agent, signed by all of the claimants with proper address given, must be submitted with this waiver.
- 7. This form **must** be filed no later than September 1st for the upcoming assessment year in the BLM State Office where the mining claims or sites are recorded, or the waiver cannot be granted by the BLM. (Example: to obtain a waiver for the assessment year 2000, which begins at noon on September 1, 1999, you **must** qualify for and file for a waiver no later than September 1, 1999, in the proper BLM State Office).
- 8. For all mining claims which require assessment work, you must record an affidavit of labor on or before the December 30th immediately following the filing of this waiver. For all other mining claims or sites waived, you must record a notice of intent to hold on or before the December 30th immediately following the filing of this waiver.
- 9. Mill and tunnel sites may also be listed upon this waiver and be waived from payment of the maintenance fee. A notice of intent to hold for these sites is required to be filed by the December 30th following the filing of this waiver.

NOTICE/BURDEN HOURS STATEMENT

The Privacy Act of 1974, as amended, and the regulation in 43 CFR 2.48(d) provide that you be furnished the following information in connection with the information required by this certification of waiver from rental fees.

AUTHORITY: 30 U.S.C. 28-28k; 43 U.S.C. 1201, 1457, 1740, and 1744; and 43 CFR 3830.

PRINCIPLE PURPOSE: This information is to be used to verify that the owner(s) (claimants) of a mining claim has complied with 30 U.S.C. 28f and is entitled to perform assessment work in lieu of paying the maintenance fee for the mining claims listed on this form.

ROUTINE USE: (1) Adjudication of the claimant(s) certification of waiver from paying the maintenance fee otherwise required by 30 U.S.C. 28f. (2) Disclosure may be made to appropriate Federal agencies when location is made within the agency's geographic area of responsibility. (3) Information from the record and/or the record will be transferred to the appropriate Federal, State, or local agency, or a member of the public in response to a specific request for pertinent information. (4) Information may also be provided to the Department of Justice or in a proceeding before a court or adjudicative body; or to Federal, State, local or foreign agencies when needed for enforcement of civil or criminal codes or applicable regulations concerning title rights upon the public land.

EFFECT OF NOT PROVIDING INFORMATION: Disclosure of this information is required by 30 U.S.C. 28f and 43 CFR Part 3830 for those qualified claimants wishing to take the small miner waiver allowed. Failure to supply the information required in this form to support the claimants certification of waiver from payment of the otherwise required maintenance fees will result in the waiver being disallowed and the mining claims subject to forfeiture by BLM under 30 U.S.C. 28i.

The Paperwork Reduction Act of 1995 requires us to inform you that:

This information is being collected to allow the BLM to determine if you qualify for a waiver from the payment of \$100 per mining claim or site maintenance fee established in 30 U.S.C. 28f and the implementing regulations at 43 CFR 3830. A response to this request is required in accordance with the statute to obtain your benefit.

BLM would like you to know that you do not have to respond to this, or any other, Federal agency-sponsored information collection unless it displays a currently valid OMB control number.

Public reporting burden for this form is estimated to average 20 minutes (.33 hours) per response, including time to review instructions, gathering and maintaining data, and completing and reviewing the form. Direct comments regarding this burden estimate, or any other aspect of this form, to the U.S. Department of the Interior, Bureau of Land Management, (1004-0114) Bureau Information Collection Clearance Officer (WO-630), Mail Stop 401 LS, 1849 C St, N.W., Washington, D.C. 20240.

FOR OFFICIAL USE ONLY

PO :SI 9 0E 3UA 010S

BLM AZ STATE OFFICE

Telephone: (a)2	Seldon Lane - 85345 s is a change of address. 882.8473 DEP @ AOL Lon		Amo	<u>3</u> 3990 395	633 867
1. State of Arizona, Co 2. I (Name)	8803 W. S	seldon Lu.	BLM Date Stamp	HOEMIX, ARIZONA	VED TEO
State <u>A2</u> Zip <u>853</u> eighteen years of age, U.S.C. 1001 pertaining correct according to the	being duly sworn, do and that all of the facts set to the filing of false, fictitious best of my knowledge, infordeddress (If not shown in Item	epose and say that I am a forth in this affidavit, subjus, or fraudulent statemer	a citizen of the L ect to the provis nts with the Unite	Jnited States ions and per ed States, ar	s, more than
5. That I am personally expense of the owner(s	acquainted with the mining of said claim(s). Said cont (optional) Mining District;	liguous group of claims, I	isted on this doc	ere made by ument, are s ty, Arizona.	and at the situated in the
Line NUMBER	CLAIM/SITE NAME	COUNTY RECORDER DATA (If available)	R TWP	RNG	SEC
1 389633	BC6020#3 BC GOLD #4	B-4584 - P-39 B-4647- P-9-	55 9N 71 9N	2E 2E	21

d Return Document to:

essley

3

4

5

6

Form: MCF108 Revised Jan. 2006 Page 1 of 2



	BLM Date Stamp	RECEIVED RECEIVED RECEIVED RECEIVED RECEIVED RECEIVED RECEIVED RECEIVED
7		
8		
9		
10		
upon said claim(s) or upon one or more of a contiguous a contiguous group of claims for the benefit of all, not in 7. That the following persons were employed to perform Pressley Glenn Mellot 18. That the work and improvements performed were:	ncluding the location work. m the work and improvements described Allison, and D	cribed herein: Jenis Broderick
Dated: 12/4/09 Signature:	Inley	
By: AND SWORN TO before me, a Notary	Public, this day of	Dec 2069
Notary Public		
My Commission Expires OCT. FF	012	
Bureau of Land Management Arizona State Office	No. of Claims:x Check No.: <u>5753</u> Init. Receipt No.: <u>2047300</u> For BLM Use Only	\$10 = <u>Jooo</u>
NEIL A. INTERV PUBLIC - ARIZONA	L	

Form: MCF108 Revised Jan. 2006 Page 2 of 2

United States Department of the Interior Bureau of Land Management

BUSINESS & SUPPORT SVCS DIV ONE N CENTRAL AVE SUITE 800 PHOENIX, AZ 85004 -4427

Phone: (602) 417-9200

Receipt

No:

2047300

Transaction #: 2113004

Date of Transaction: 12/04/2009

CUSTOMER: JAMES PRESSLEY JR

8803 W SELDON LN

PEORIA,AZ 85345-2518 US

LINE #	QTY	DESCRIPTION	REMARKS	UNIT PRICE	TOTAL
1	1.00	LOCATABLE MINERALS / MINING CLAIMS-NOT NEW-UNADJUD,ONE AUTH NO. ONLY / MINING CLAIM MONEY RECEIVED CASES: AMC389633/\$20.00	POL (2)	- n/a -	20.00
			TOTA	L:	\$20.00

	PAYMENT INFORMATION						
1	AMOUNT:	20.00	POSTMARKED:	N/A			
	TYPE:	CHECK	RECEIVED:	12/04/2009			
	CHECK NO:	5753	2				
		PRESSLEY JR, JAMES 8803 W SELDON LN PEORIA AZ 85345-2518 US					

REMARKS	

This receipt was generated by the automated BLM Collections and Billing System and is a paper representation of a portion of the official electronic record contained therein.

Form 3830-2 (March 2007)

UNITED STATES DEPARTMENT OF THE INTERIOR BUREAU OF LAND MANAGEMENT

626

MAINTENANCE FEE WAIVER CERTIFICATION

FORM APPROVED OMB NO. 1004-0114 Expires: February 28, 2010

AMC 389633

SEE INSTRUCTIONS ON REVERSE

- 1. This small miner waiver is filed for the assessment year beginning at noon on September 12000 and ending at noon on September 12010
- 2. The undersigned and all related parties owned ten or fewer mining claims, mill, or tunnel sites located and maintained on Federal lands in the United States of America on September 1, 2009
- 3. The undersigned have performed the assessment work **required by law** for each mining claim listed **prior to filing this waiver** and understand that by filing this form; an affidavit of assessment work **must** be recorded by the December 30th following the filing of this waiver.
- 4. The undersigned understand that if the assessment work obligation has not yet come due under 30 U.S.C. 28 (for those claims in their first assessment year only); a notice of intent to hold reciting this condition **must** be recorded by the December 30th following the filing of this waiver.
- 5. The undersigned understand that mill and tunnel sites may also be listed upon this waiver and be waived from payment of the maintenance fee; and that a notice of intent to hold for these sites is required to be recorded by the December 30th immediately following the filing of this waiver.
- 6. The undersigned understand and acknowledge that pursuant to 43 U.S.C. 1212 and 18 U.S.C. 1001; the filing or recording of a false, fictitious, or fraudulent document with the Bureau of Land Management may result in a fine of up to \$250,000, a prison term not to exceed five years, or both.
- 7. The mining claims, mill or tunnel sites for which this waiver from payment of the maintenance fees is requested are:

CLAIM OR SITE NAME	BLM RECORDATION SERIAL NUMBER
1. BC GOLD #3	AMC 389633
2.	CO . s.
3.	LM AZ
4.	AZ S
5.	EC S
6.	A O
7.	A E
8.	2 " "
9.	38 A
10.	
The owner(s) (claimants) of the above mining claims and sites are:	m Deling
(Owner's Name - Please Print) 8803 W. Seldon Loi	(Owner's Signature)
$ \begin{array}{c cccc} \hline Peoria & A2 & 85345 \\ \hline (City) & (State) & (Zip Code) \end{array} $	
Clenn Mellott W	William
(Owner's Name - Please Print) 17756 E Rocking J Ln (Street or P.O. Box)	(Owner's Signature)
Devey #2 86321	
(City) / (State) (Zip Code)	
ROB Allison Arca Robert	Rot allein
(Owner's Name - Please Print) 26907 N. 176 M. DR.18	(Öwner's Signature)
(Street or P.O. Box) (City) (State) (Zip Code)	1/20
(Continued on page 2)	

Dennis P BREDERICK	Dunes P	Broden	u
(Owner's Name - Please Print)	(Owne	er's Signature)	
13139 N2/S+AVE	thoen ix		85009
(Street or P.O. Box)	(City)	(State)	(Zip Code)
(Owner's Name - Please Print)	(Own	er's Signature)	
(Street or P.O. Box)	(City)	(State)	(Zip Code)
(Owner's Name - Please Print)	(Owne	er's Signature)	
(Street or P.O. Box)	(City)	(State)	(Zip Code)
(Owner's Name - Please Print)	(Owne	er's Signature)	
(Street or P.O. Box)	(City)	(State)	(Zip Code)

INSTRUCTIONS

- This certification is made under the provisions of § 1744 of Title 43 and § 28-28k of Title 30 of the United States Code; and the regulations thereunder (43 CFR Part 3830).
- The claimant(s) must fill in the dates in paragraph 1 for the beginning and ending of the assessment year for which this waiver is sought.
- 3. The claimant(s) **must** fill in the date in paragraph 2 for the beginning of the assessment year for which this waiver is sought.
- All claim and site names and Bureau of Land Management (BLM) serial numbers must be listed for the mining claims, mill sites, and tunnel sites for which the waiver is sought.
- All owners of the mining claims, mill sites, and tunnel sites and their addresses must be given.
- 6. This waiver form must be signed by all the claimants or their designated agent, in original form. If an agent is designated, a notarized designation of agent, signed by all of the claimants with proper address given, must be submitted with this waiver.
- 7. This form **must** be filed no later than September 1st for the upcoming assessment year in the BLM State Office where the mining claims or sites are recorded, or the waiver cannot be granted by the BLM. (Example: to obtain a waiver for the assessment year 2000, which begins at noon on September 1, 1999, you **must** qualify for and file for a waiver no later than September 1, 1999, in the proper BLM State Office).
- 8. For all mining claims which require assessment work, you must record an affidavit of labor on or before the December 30th immediately following the filing of this waiver. For all other mining claims or sites waived, you must record a notice of intent to hold on or before the December 30th immediately following the filing of this waiver.
- Mill and tunnel sites may also be listed upon this waiver and be waived from payment of the maintenance fee. A notice of intent to hold for these sites is required to be filed by the December 30th following the filing of this waiver.

NOTICE/BURDEN HOURS STATEMENT

The Privacy Act of 1974, as amended, and the regulation in 43 CFR 2.48(d) provide that you be furnished the following information in connection with the information required by this certification of waiver from rental fees.

AUTHORITY: 30 U.S.C. 28-28k; 43 U.S.C. 1201, 1457, 1740, and 1744; and 43 CFR 3830

PRINCIPLE PURPOSE: This information is to be used to verify that the owner(s) (claimants) of a mining claim has complied with 30 U.S.C. 28f and is entitled to perform assessment work in lieu of paying the maintenance fee for the mining claims listed on this form.

ROUTINE USE: (1)Adjudication of the claimant(s) certification of waiver from paying the maintenance fee otherwise required by 30 U.S.C. 28f. (2) Disclosure may be made to appropriate Federal agencies when location is made within the agency's geographic area of responsibility. (3) Information from the record and/or the record will be transferred to the appropriate Federal, State, or local agency, or a member of the public in response to a specific request for pertinent information. (4) Information may also be provided to the Department of Justice or in a proceeding before a court or adjudicative body; or to Federal, State, local or foreign agencies when needed for enforcement of civil or criminal codes or applicable regulations concerning title rights upon the public land.

EFFECT OF NOT PROVIDING INFORMATION: Disclosure of this information is required by 30 U.S.C. 28f and 43 CFR Part 3830 for those qualified claimants wishing to take the small miner waiver allowed. Failure to supply the information required in this form to support the claimants certification of waiver from payment of the otherwise required maintenance fees will result in the waiver being disallowed and the mining claims subject to forfeiture by BLM under 30 U.S.C. 28i.

The Paperwork Reduction Act of 1995 requires us to inform you that:

This information is being collected to allow the BLM to determine if you qualify for a waiver from the payment of \$100 per mining claim or site maintenance fee established in 30 U.S.C. 28f and the implementing regulations at 43 CFR 3830. A response to this request is required in accordance with the statute to obtain your benefit.

BLM would like you to know that you do not have to respond to this, or any other, Federal agency-sponsored information collection unless it displays a currently valid OMB control number.

Public reporting burden for this form is estimated to average 20 minutes (.33 hours) per response, including time to review instructions, gathering and maintaining data, and completing and reviewing the form. Direct comments regarding this burden estimate, or any other aspect of this form, to the U.S. Department of the Interior. Bureau of Land Management, (1004-0114) Bureau Information Collection Clearance Officer (WO-630), Mail Stop 401 LS, 1849 C St, N.W., Washington, D.C. 20240.

8 E FOR OFFICIAL USE ONLY

BLM AZ STATE OFFICE

Revised Jan. 2006 Page 1 of 2

Telepho	one: <u>602 8</u>	s is a change of address. 82.8473 PDEP @ aol . Com				\
AFFIDA	VIT OF PERF	ORMANCE OF ANNUAL W	ORK		70	2
1. State	of Arizona, Co	unty of Vava pai	ss: BL	.M	E	LM AZ S
2. I (Nan	ne) Jim F	ressley	Da Sta	te	×	ECE ST.
1. State of Arizona, County of Vava pai ss: 2. I (Name) Jim Pressley 3. Reside at (Address) 8803 W. SELDON W.					1 7	ATE OFFICE
City PEDRIA County Mari copa						FICE
5. That I expense	am personally of the owner(s	e best of my knowledge, info address (If not shown in Item acquainted with the mining acquainted with the mining of said claim(s). Said conti	claim(s). The work and improduous group of claims. listed	d on this docui	e made by ment. are s	and at the situated in the
Line No.	AMC NUMBER	CLAIM/SITE NAME	COUNTY RECORDER DATA (If available)	TWP	RNG	SEC
1	389 <i>6</i> 33	BC60LD#3		9N	JE	21
2						
3						
4						
5						
6			,			
					Form: MC	CF108

ENTERED INTO COMPUTER

... When Recorded Return Document to:

•					BLM Date Stamp		PHOENIX, ARIZONA	2008 DEC A : 3	RECFIVED
	7								
ļ	δ								
-	9								
Ĺ	10						·		
7. 3. 8. K	6. That between the dates starting at 12 o'clock noon on September 1, 20 on and ending at 12 o'clock noon on September 1, 20 on at least \$ 100.0000 dollars worth of work and improvements were done and performed upon said claim(s) or upon one or more of a contiguous group of claims for the benefit of all, wholly or partly outside of a contiguous group of claims for the benefit of all, not including the location work. 7. That the following persons were employed to perform the work and improvements described herein: Tim Pressley, Glenn Mellot, Rob Allison, and Denis Broderick. 8 That the work and improvements performed were: Road repair, Soil and gravel sampling, and debris removal								
			Signature:/	m/n	My other	0	1		-
Ву	:_ <u></u>	Jim Picss	SWORN TO before me. a No	tarv Públic. this	NO NO	William Day TARY PUBLIC MARICOPA C My Commission July 10, 2	OUNTY n Expires	8	
		Public	July 10 b	011	\$\$\$\$\$\$		SSSS	2	
Bu Ar	reau izona	of Land Mana State Office .blm.gov		No. of Clai Check No. Receipt No. For BLM Us	: <u>CC</u> :: 1831	x \$1 Init 7 104	0= <u>/</u> 0 VM(5-

Form: MCF108 Revised Jan. 2006

Page 2 of 2

United States Department of the Interior Bureau of Land Management

BUSINESS & SUPPORT SVCS DIV ONE N CENTRAL AVE SUITE 800 PHOENIX, AZ 85004 -4427 Receipt <u>C.F.</u> 389633

No:

1837104

Phone: (602) 417-9200

Transaction #: 1896395
Date of Transaction: 12/11/2008

CUSTOMER: JAMES PRESSLEY JR
8803 W SELDON LN
PEORIA, AZ 85345-2518 US

LINE #	QTY	DESCRIPTION	REMARKS	UNIT PRICE	TOTAL
1	1.00	LOCATABLE MINERALS / MINING CLAIMS- NOT NEW-UNADJUD,ONE AUTH NO. ONLY / MINING CLAIM MONEY RECEIVED CASES: AMC389633/\$10.00	POL 2008/1	- n/a -	10.00
	TOTAL: \$				

PAYMENT INFORMATION							
NOTE: It	NOTE: Items will appear on credit card statement as "Bureau of Land Mgmt CO".						
1	AMOUNT:						
	TYPE:	CREDIT CARD	RECEIVED:	12/11/2008			
		PRESSLEY JR, JAMES 8803 W SELDON LN PEORIA AZ 85345-2518 US					
	CARD NO:	XXXXXXXXXXXX7129	AUTH CODE:	011613			
	NAME ON CARD:	JAMES A PRESSLEY JR					
	EXPIRES: 09/2011						
	SIGNATURE:						

REMARKS	

This receipt was generated by the automated BLM Collections and Billing System and is a paper representation of a portion of the official electronic record contained therein.

Pull carl file to check if addition A (PUL was filed with his. http://cbs.blm.gov/cgibin/cbsp/left frame menu 11/17/2009

Form 3830-2 (November 2007)

(City)

(Continued on page 2)

(State)

(Zip Code)

ED STATES DEPARTMENT OF THE INTERIOR **BUREAU OF LAND MANAGEMENT**

FORM APPROVED OMB NO. 1004-0114

Expires: February 28, 2010

MAINTENANCE FEE WAIVER CERTIFICATION SEE INSTRUCTIONS ON PAGE 2

1.	This small miner waiver is filed for the assessment year beginning at noon on September 1,	200	and ending at noon on September	, 200
2.	The undersigned and all related parties owned ten or fewer mining claims, mill, or tunnel sit	es locat	ed and maintained on Federal lands	in the

United States of America on September 1,2008

3. The undersigned have performed the assessment work required by law for each mining claim listed prior to filing this waver and understand that by filing this form; an affidavit of assessment work must be recorded by the December 30th following the filing of this waiver.

- 4. The undersigned understand that if the assessment work obligation has not yet come due under 30 U.S.C. 28 (for those claims in their first assessment year only); a notice of intent to hold reciting this condition must be recorded by the December 30th following the filing of this waiver.
- 5. The undersigned understand that mill and tunnel sites may also be listed upon this waiver and be waived from payment of the maintenance fee; and that a notice of intent to hold for these sites is required to be recorded by the December 30th immediately following the filing of this waiver.
- 6. The undersigned understand and acknowledge that pursuant to 43 U.S.C. 1212 and 18 U.S.C. 1001; the filing or recording of a false, fictitious, or

fraudulent document with the Bureau of Land Management may result in a fine of up to \$250,000, a prison term not to exceed five years, or both. 7. The mining claims, mill or tunnel sites for which this waiver from payment of the maintenance fees is requested are: CLAIM OR SITE NAME BLM RECORDATION SERIAL NUMBER 1. BC GOLD #3 AMC 389633 2. 3. 4. 5. 6. 7. 8. 9. 10. The owner(s) (claimants) of the above mining claims and sites are: Jim Pressley (Owner's Name - Please Print) 8803 W. Seldon Ln (Street or P.O. Box) Peoria 85345 az (City) (State) (Zip Code) Glen Mellott (Owner's Name - Please Print) **PO BOX 162** (Street or P.O. Box) Mayer **A7** 86333 (City) (State) (Zip Code) Rob Allison Robert (Owner's Name - Please Print) (Owner's Signature) 26907 N. 176th DR (Street or P.O. Box) RS 9/17/08 AZ Surprise 85387

Demo P B	Signature)	(
Thoenix	AZ	85029
(City)	(State)	(Zip Code)
(Owner's	Signature)	
(City)	(State)	(Zip Code)
(Owner's	Signature)	
(City)	(State)	(Zip Code)
(Owner's	Signature)	
(City)	(State)	(Zip Code)
me for any person knowingly and willfully presentations as to any matter within its ju	to make to any de risdiction.	epartment or
	(Owner's (City) (Owner's (City	(Owner's Signature) (City) (Owner's Signature) (City) (State) (Owner's Signature) (Owner's Signature) (Owner's Signature)

INSTRUCTIONS

- 1. This certification is made under the provisions of §1744 of Title 43 and § 28-28k of Title 30 of the United States Code; and the regulations thereunder (43 CFR Part 3830).
- 2. The claimant(s) must fill in the dates in paragraph 1 for the beginning and ending of the assessment year for which this waiver is sought.
- 3. The claimant(s) must fill in the date in paragraph 2 for the beginning of the assessment year for which this waiver is sought.
- 4. All claim and site names and Bureau of Land Management (BLM) serial numbers must be listed for the mining claims, mill sites, and tunnel sites for which the waiver is sought.
- 5. All owners of the mining claims, mill sites, and tunnel sites and their addresses must be given.
- 6. This waiver form must be signed by all the claimants or their designated agent, in original form. If an agent is designated, a notarized designation of agent, signed by all of the claimants with proper address given, must be submitted with this waiver.
- 7. This form must be filed no later than September 1st for the upcoming assessment year in the BLM State Office where the mining claims or sites are recorded, or the waiver cannot be granted by the BLM. (Example: to obtain a waiver for the assessment year 2000, which begins at noon on September 1, 1999, you must qualify for and file for a waiver no later than September 1, 1999, in the proper BLM State Office).
- 8. For all mining claims which require assessment work, you must record an affidavit of labor on or before the December 30th immediately following the filing of this waiver. For all other mining claims or sites waived, you must record a notice of intent to hold on or before the December 30th immediately following the filing of this waiver.
- 9. Mill and tunnel sites may also be listed upon this waiver and be waived from payment of the maintenance fee. A notice of intent to hold for these sites is required to be filed by the December 30th following the filing of this waiver.

FOR OFFICIAL USE ONLY

PHOENIX, ARIZONA

5008 VNC SO ∀ & 3.

NOTICES

The Privacy Act of 1974 and the regulation in 43 CFR 2.48 (d) provide that you be furnished the following information in connection with the information required by this certification of waiver from rental fees.

AUTHORITY: 30 U.S.C. 28-28k; 43 U.S.C. 1201, 1457, 1740, and 1744; and 43 CFR 3830.

PRINCIPLE PURPOSE: This information is to be used to verify that the owner(s) (claimants) of a mining claim has complied with 30 U.S.C. 28f and is entitled to perform assessment work in lieu of paying the maintenance fee for the mining claims listed on this form. ROUTINE USE: (1) Adjudication of the claimant(s) certification of waiver from paying the maintenance fee otherwise required by 30 U.S.C. 28f. (2) Disclosure may be made to appropriate Federal agencies when location is made within the agency's geographic area of responsibility. (3) Information from the record and/or the record will be transferred to the appropriate Federal, State, or local agency, or a member of the public in response to a specific request for pertinent information. (4) Information may also be provided to the Department of Justice or in a proceeding before a court or adjudicative body; or to Federal, State, local or foreign agencies when needed for enforcement of civil or criminal codes or applicable regulations concerning title rights upon the public land.

EFFECT OF NOT PROVIDING INFORMATION: Disclosure of this information is required by 30 U.S.C. 28f and 43 CFR Part 3830 for those qualified claimants wishing to take the small miner waiver allowed. Failure to supply the information required in this form to support the claimants certification of waiver from payment of the otherwise required maintenance fees will result in the waiver being disallowed and the mining claims subject to forfeiture by BLM under 30 U.S.C. 28i.

The Paperwork Reduction Act of 1995 requires us to inform you that:

The BLM collects this information to determine if you qualify for a waiver from the payment of \$125 per mining claim or site maintenance fee established in 30 U.S.C. 28f and the implementing regulations at 43 CFR 3830.

Response to this request is required in accordance with the statute to obtain your benefit.

The BLM would like you to know that you do not have to respond to this or any other Federal agency-sponsored information collection unless it displays a currently valid OMB control number.

BURDEN HOURS STATEMENT: Public reporting burden for this form is estimated to average 20 minutes per response, including time to review instructions, gathering and maintaining data, and completing and reviewing the form. Direct comments regarding this burden estimate or any other aspect of this form to the U.S. Department of the Interior, Bureau of Land Management (1004-0114), Bureau Information Collection Clearance Officer (WO-630), Mail Stop 401 LS, 1849 C St., N.W., Washington, D.C. 20240.

RECEIVED

PHOENIX, ARIZONA
PHOENIX, ARIZONA

NOTICE OF INTENTION TO HOLD MINING CLAIMS/SITES When Recorded Return Document to:	BLM Date Stamp	PHOENIX, ARI	2008 AUG 20 A	RECEIVE BLM AZ STATE			
Check here if this is a change of address. Telephone:		ARIZONA	۾ س	OFFICE			
E-mail Address				m			
I (We) intend to hold the claims(s) and/or site(s) listed below for the calendar year 2000, and I (We) have filed or will a Notice of Intent to Hold in the county where the claim (s) is located. Reason for filing a Notice of Intent to Hold instead of an assessment work filing (check one): Maintenance fee was paid to maintain claim(s) during this assessment year. Mill or tunnel sites. Claim(s) was located during the current assessment year. BLM has deferred assessment work (attach copy of decision granting deferment, or pending petition for deferment including date petition was filed.)							

Line No.	AMC NUMBER	CLAIM/SITE NAME	COUNTY RECORDER DATA (If available)	TWP	RNG	SEC
1	389633	BC Gold#3		9N	2E	21
2					0.72	1
3						
4						
5		-				
6						
7						
8						
9						
10						

Form: MCF110 Revised Jan.2006 Page 1 of 2

NOTICE OF INTENTION TO HOLD MINING CLAIR page 2	MS/SITES	
	BLM Date Stamp	BLM AZ STATE OFFI 2008 AUG 20 A 9: 3 PHOENIX, ARIZONA
		FFICE 9: 37
1. State of Arizona, County of Yavapa	ı,	– m
2.1 (Name) Jim Pressley		
3. Reside at (Address) <u>8803</u> W.	Seldon Ln.	
City Peorta County Maricopa say that I am a citizen of the United States, more that notice, subject to the provisions and penalties of 18 statements with the United States, are true and corresponding to the context of the country Maricopa.	U.S.C. 1001 participants the fill	
4. Owner's name and address (If not shown in Items		
5. Dated: <u>08/19/08</u> Signature:	n Inley	
Bureau of Land Management Arizona State Office www.az.blm.gov	No. of Claims: x \$10 Check No: C Init 8 Receipt No.: / 766086)= <u>/0,00</u>
	For BLM Use Only	

Form: MCF110 Revised Jan. 2006 Page 2 of 2



United States Department of the Interior Bureau of Land Management

Receipt

BUSINESS & SUPPORT SVCS DIV ONE N CENTRAL AVE SUITE 800 PHOENIX, AZ 85004 -4427

No:

1766086

Phone: (602) 417-9200

Transaction #: 1823696

Date of Transaction: 08/20/2008

CUSTOMER: JAMES PRESSLEY JR

8803 W SELDON LN PEORIA,AZ 85345

LINE #	QTY	DESCRIPTION	REMARKS	UNIT PRICE	TOTAL
1	1.00	HATETH NO ONE V / MINING CI AIM I	WAIV-2009 & NOI (1)	- n/a -	10.00
	TOTAL: \$10.00				

	PAYMENT INFORMATION						
NOTE:	NOTE: Items will appear on credit card statement as "Bureau of Land Mgmt CO".						
1	AMOUNT:	POSTMARKED: N/A					
	TYPE:	CREDIT CARD	RECEIVED: 08/20/2008				
	NAME:	PRESSLEY JR, JAMES 8803 W SELDON LN PEORIA AZ 85345					
	CARD NO:	XXXXXXXXXXXX7129	AUTH CODE: 093312				
	NAME ON CARD:	JAMES A PRESSLEY JR					
	EXPIRES:	09/30/2011					
	SIGNATURE:						

REMARKS	

NOTICE!!

These documents have been scanned! Do not place un-scanned documents beneath this notice! Do not remove this notice from this file!

GPO Jacket No. 560-102
Print Order 61540
Rise Business Services, LLC
Job=AZ15 5/23/2019

Box Number= AZ15085

Claim Begin-End: AMC389633-AMC389633

5 Miscellaneous



NO DOCUMENTS FOUND

NO DOCUMENTS FOUND NO DOCUMENTS FOUND

NOTICE!!

These documents have been scanned!

Do not place un-scanned documents beneath this notice! Do not remove this notice from this file!

> GPO Jacket No. 560-102 Print Order 61540 Rise Business Services, LLC Job=AZ15 5/23/2019



Box Number = AZ15085



Claim Begin-End: AMC389633-AMC389633

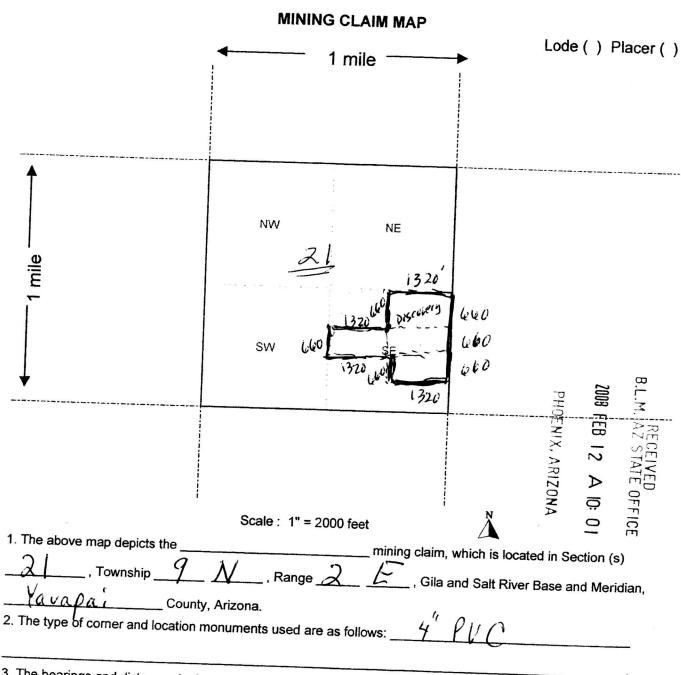
6 Location Notices-Amendments and Supporting Documents



MINING CLAIM STATUS REPORT	Wate Entry OK MTP CHECKED BY & V
DATA ENTRY OK (70)	GEO CHECKED BY
LEAD SERIAL NO. AMC 389633 TH	HROUGH AMC
#LODE LOCATION FEE @ #/_PLACER PROCESSING FEE #ASSOCIATION PL MAINTENANCE F #MILL SITE OVERAGE #TUNNEL SITE SHORTAGE OTHER FEES ENOUGH LOCATORS TOTAL YES [] NO [] (4) 80 Ac	(@\$15 = \$ /5
OVER-THE-COUNTER [X] MAIL []	TIMELY FILED: YES [V] NO[]
LEGAL DESCRIPTION: T R SI T R SI T R SI T R SI	EC
BLM [X] FOREST SERVICE []	SUBJ TO PL 359: YES[] NO[]
WILDERNESS AREA: NO [X] YES []	
SPLIT ESTATE: SX [] PX [] SRHA [] PROPER NOTICE FILED IF LOCATED ON SRH	OTHER [] N/A [] A LANDS-YES [] NO []N/A []
RECONVEYED MINERALS ON BLM LANDS R FROM 1944 TO 1993. OPEN TO ENTRY ON:	EQUIRE OPENING ORDERSN/A []
COMMENTS/STATUS: VOID [] PARTIALI WITHDRAWN LANDS [] OTHER []	Y VOID [] PVT MINERALS []
Claimant acknowledges that portions of the following voidable.	ng claim(s) site(s) may be void or
Signature of cl	
FINAL ADJUDICATION(TO DATE 6-10-08

	*	AMC 3	3896	33	
LOCATION NOTICE FOR PLACER MINING CLAIM				21	-80
NOTICE IS HEREBY GIVEN that the BC Gold # 3			PHOENIX. ARIZONA	2008 FEB	B.L.M. AZ
placer mining claim has been located by	BLM Date		HIX. A	8 12	SIAIE
whose current mailing	Stamp		RIZ	\triangleright	
address is 8803 W. Seldon Ln			NO.	Ö	0F F ICE
Proma, AZ, 85345			Þ	0	CE
The general course of this claim is	and	it is situate	d in		
County Arizona					
This claim is 2640 feet in length and 1980	_ feet in w	idth. This cl	aim rur	s from	the
location monument on which this location notice is posted approximately	v (660)	feet in a	1/4	4.14	
direction to the NE end line and 1890 feet in a Souther	y direction	on to the	SE E	en	- d line
This claim is marked by four monuments, one at each comer of the clain	/ 1	-			
The location monument on which this notice is posted is situated $\frac{1}{2}$, Range $\frac{1}{2}$, Gila Salt River Base and Meridi	within Co	ection 2	<u>/,</u> To	ownshi	p
Portions of the following local subdivision (-) (1	an, Anzor	ia. This claii	m enco	mpass	es
portions of the following legal subdivision(s) if located by legal subdivision	or the fo	llowing quar	ter sec	tion (s)	
section (s), Township (s) and Range (s)	SE 4	9N 2L		500 p	21
,Gila	Salt Rive	r Base and	Meridia	n Ariz	ona
The locality of this claim with reference to some natural object or					
nformation (if any) concerning its locality are as follows:	permanen	it monumen	i and a	aditiona) i
					_
ATED AND POSTED on the ground this day of	W. 20				_ ·
, VCVCV (1	Donnes	Broderuk			
,	, , , ,	I		MCF1 July 20	-

This form is available from the Arizona Department of Mines & Mineral Resources and may be reproduced.



3. The bearings and distances in degrees and feet between claim corners are as depicted on the map.

Form MCF100a Revised July 2005

This form is available from the Arizona Department of Mines & Mineral Resources and may be reproduced.

DEPARTMENT OF INTERIOR BUREAU OF LAND MANAGEMENT

RUN DATE:

02/12/2008 Page 1 of 1

Input Parameters for Geographic Report with Land

System Id = CR

Admin State = AZ

Geo State =

Casetype Begins With

Case Disp Txt = AUTHORIZED, CANCELLED, EXPIRED, PENDING, REJECTED, RELINQUISHED, VOID, WITHDRAWN

Mer Twp Rng = 14 0090N 0020E

Section = 021

Mtrs =

Commodity =

Commodity Txt =

Pending Org =

Pend Org Decode =

Total Rows Returned:

6

RUN TIME: 09:36 AM

Adm State: AZ

UNITED STATES DEPARTMENT OF INTERIOR
BUREAU OF LAND MANAGEMENT
GEOGRAPHIC REPORT WITH LAND
Sorted by Serial Number

RUN DATE:

02/12/2008

Page 1 of 1

Serial Number:

AZA 002936

Total Case Acres:

65,501.000

<u>Casetype</u> <u>Case Disp</u> 14 0090N 0020E <u>Sect</u> <u>Sur Typ</u> <u>Sur Num</u> <u>Suff</u> <u>Subdivision</u> <u>Act Pend</u>

246100 AUTHORIZED

021 ALIQ MNR N2,SW,,NESE,W2SE;

N2SESE;

Serial Number:

AZA 033350

Total Case Acres:

640.050

<u>Casetype</u> <u>Case Disp</u> 14 0090N 0020E <u>Sect</u> <u>Sur Typ</u> <u>Sur Num</u> <u>Suff</u> <u>Subdivision</u> <u>Act Pend</u>

288100 AUTHORIZED

021 ALIQ

FF

E2NE;

PORTION OF MS 4634;

Serial Number:

AZA 03335004

Total Case Acres:

928.320

<u>Casetype</u> <u>Case Disp</u> 14 0090N 0020E <u>Sect</u> <u>Sur Typ</u> <u>Sur Num</u> <u>Suff</u> <u>Subdivision</u> <u>Act Pend</u>

280004

AUTHORIZED

021 ALIQ

FF

E2NE;

PORTION OF MS 4634;

TOWNSHIP 9 NORTH RANGE 2 EAST OF THE GILA AND SALT RIVER MERIDIAN, ARIZONA

STATUS OF PUBLIC DOMAIN

YAVAPAI COUNTY

LAND AND MINERAL TITLES AND ACQUIRED LANDS 4 39.31 3 39.47 2 39.61 1 39.77 4 39.45 3 39.87 2 39.89 1 39.91 4 39.91 3 39.87 2 39.85 38.42. 3 39.72 2 39.53 1 39.34 A 19323 34. INDEX TO SEGREGATED TRACTS 6 38.39 RESURVEY ORIGINAL SURVEY A 22689 SUBDIVISION Cooperative Mgm Agreement AR 032230 R/W PHX 084081 200' 38.33 AR 032230 R/W PHX 08407 38.29 AR 032230 R/W PHX 084079 200 2 38.28 3 38.26 FOR ORDERS AFFECTING DISPOSAL OR USE OF UNIDENTIFIED LANDS WITHDRAWN FOR CLASSIFICATION, 4 38.25 MINERALS, WATER AND/OR OTHER PUBLIC PURPOSES, AZA 23700-23 Declaration of Taking All Min REFER TO INDEX OF MISCELLANEOUS DOCUMENTS. DIST NO 2 1 38.25 MDS 35 NE 8 SE 36 NW 8 SW 1138507 D/C All Min 2 38.29 37 SW 13 3 38.31 18 16 A 22632 R/W 7.5' Sec 22 : W1/2NW1/4, NW1/4SW1/4, SE1/4SW1/4 M&B (Min Dnly) 02-95-0025 A 23340 Special Lds Use Per 4 38.35 02-73-0047 D/C AU Min NO Sec 5 : Lot 1 M&B AZA 27529 R/W 5' 1 38.36 Sec 26 : S1/2E/2SW1/4, S1/2W1/2SE1/4 AZA 23700-23 Decl of Taking All Min A 22699 Deed Recon Sec 22 : E1/2, NW1/4 except Surface Patent 2 38.35 1138507 D/C All Min 02-730047, N1/2SW1/4, SE1/4SW1/4 23 19 20 21 AZA 27214 R/W 3 38.35 Sec 24 : E1/2SE1/4 AZA 23700-23 Declaration of Ta AZA 23700-23 S Decl of Taking 12457 Apin NOA 32433 Apin NOA 32434 Apin NO 32435 Apin NO AZA 27211 R/W 4 38.34 A 22699 Deed Recon Sec 10 : NW1/4NW1/4NE1/4 __ 1113760 1108219 D/C All Min 28 28 38 88 AZA 27222 R/W 34'05'57.35"N Sec 24 : E1/2SE1/4 1 38.26 Lat 1005287 D/C Long 112'05'55.40"W SEE SUPPLEMENTAL PLAT 2 38.10 1124631 D/C All 27 26 29 28 3 37.94 1109491 D/C All A 22699 Deed Reco Proc 7263 Wdl Agua Fria NMON AZA 23700-23 Declaration of Takin 4 37.78 125545 D/C All Min 1109491 D/C All Min FPA 948274 D/C 957167 D/C 1113029 D/C All, M MS 2239 1 37.27 1 37.71 1101922 D/C 993938 D/C 39.908 SEE SUPPLEMENTAL PLAT 2 37.74 A 22689 Cooperat 1131741 D/C Fis 36 32 34 3 37.76 442463 D/C 4 37.79 1224350 D/C 50.00 1049234 D/C 400039 D/C 945935 D/C 34'04'04"N 112'05'49"W CURRENT TO SCALE in chains 2-6-2004 10 5 0 10 20 30 60